

#### Town of Edson

# LAND INVENTORY REPORT – 2022

Last updated: November 2nd, 2022

This report documents all the land parcels that are owned by the Town of Edson within its jurisdiction as well as in the Yellowhead County. The purpose of this report is to categorize them as per their zoning districts and identify surplus lands.

## Table of Contents

Airport District	4
Residential	10
Urban Reserve	25
O'Dail Nesel Ve	
Parks & Recreation	29
Commercial	77
Community Services	84
Direct Control	93
Town Owned Lands in Yellowhead County	98
Surplus Lands	104
Surplus Lands	104

#### AIRPORT DISTRICT

Total Airport District Lots – 17

"is land intended to establish an area surrounding the Edson Airport and provide for appropriate airport-related land uses in accordance with the Edson Airport Vicinity Protection Plan (AVPA)"

#### AIRPORT DISTRICT



**Roll #** 3810

Legal Plan 912 2303, Block 1

Address not available

**Zoning** Airport District (AD)

**Area** 1.6 Hectares (172,223 Sq. Ft.)

**Current Use** Vacant / Treed

**Neighbourhood** not applicable



**Roll #** 3811

**Legal** Plan 912 2303, Block 1, Lot Lease

C4

Address 5717 – 6 Avenue

**Zoning** Airport District (AD)

**Area** 0.2 Hectares (21,528 Sq. Ft.)

**Current Use** Airport Land

Neighbourhood not applicable



**Roll #** 3816

**Legal** Plan 912 2303, Block 1, Lot Lease

C-1

Address 5739 – 6 Avenue

**Zoning** Airport District (AD)

**Area** 0.3 Hectares (34931 Sq. Ft.)

**Current Use** Airport Land

Neighbourhood not applicable



**Roll #** 3817

Legal Plan 912 2303, Block 1, Lot Lease

P-1

Address 1-5703 – 6 Avenue

**Zoning** Airport District (AD)

**Area** 0.04 Hectares (3920 Sq. Ft.)

**Current Use** Airport Land

Neighbourhood not applicable

#### AIRPORT DISTRICT



Roll # 3818

**Legal** Plan 912 2303, Block 1, Lot Lease

P-2


Address 2-5703 – 6 Avenue

**Zoning** Airport District (AD)

**Area** 0.3 Hectares (3750 Sq. Ft.)

**Current Use** Airport Land

**Neighbourhood** not applicable



**Roll #** 3819

**Legal** Plan 912 2303, Block 1, Lot Lease

P-3

Address 3-5703 – 6 Avenue

**Zoning** Airport District (AD)

**Area** 0.3 Hectares (3750 Sq. Ft.)

**Current Use** Airport Land

Neighbourhood not applicable



**Roll #** 3820

Legal Plan 912 2303, Block 1, Lot Lease

P-4

Address 4-5703 – 6 Avenue

**Zoning** Airport District (AD)

**Area** 0.05 Hectares (5250 Sq. Ft.)

**Current Use** Airport Land

Neighbourhood not applicable



Roll # 3821

Legal Plan 912 2303, Block 1, Lot Lease

P-5

Address 5-5703 – 6 Avenue

**Zoning** Airport District (AD)

**Area** 0.05 Hectares (5250 Sq. Ft.)

**Current Use** Airport Land

Neighbourhood not applicable

AIRPORT DISTRICT



Roll # 3822

**Legal** Plan 912 2303, Block 1, Lot Lease

P-6

Address 6-5703 – 6 Avenue

**Zoning** Airport District (AD)

**Area** 0.02 Hectares (2153 Sq. Ft.)

**Current Use** Airport Land

**Neighbourhood** not applicable



**Roll #** 3823

Legal Plan 912 2303, Block 1, Lot Lease

P-7

**Address** 7-5703 – 6 Avenue

**Zoning** Airport District (AD)

**Area** 0.05 Hectares (5250 Sq. Ft.)

**Current Use** Airport Land

Neighbourhood not applicable



**Roll #** 3824

Legal Plan 912 2303, Block 1, Lot Lease

P-8

Address 8-5703 – 6 Avenue

**Zoning** Airport District (AD)

**Area** 0.05 Hectares (5250 Sq. Ft.)

**Current Use** Airport Land

Neighbourhood not applicable



Roll # 3825

Legal Plan 912 2303, Block 1, Lot Lease

P-9

Address 9-5703 – 6 Avenue

**Zoning** Airport District (AD)

**Area** 0.05 Hectares (5250 Sq. Ft.)

**Current Use** Airport Land

Neighbourhood not applicable

#### AIRPORT DISTRICT



**Roll #** 3901

Legal Plan 012 5044, Block 1, Lot 3

Address 5908 – 4 Avenue

**Zoning** Airport District (AD)

**Area** 0.10 Hectares (10,441 Sq. Ft.)

**Current Use** Airport Land

Neighbourhood not applicable



**Roll #** 3903

Legal Plan 912 2303, Block 1

Address 5721 – 6 Avenue

**Zoning** Airport District (AD)

**Area** 0.09 Hectares (10,000 Sq. Ft.)

**Current Use** Airport Land

Neighbourhood not applicable



**Roll #** 3904

**Legal** Plan 992 5396, Block 1, Lot 1

**Address** not available

**Zoning** Airport District (AD)

**Area** 4.4 Hectares (473,612 Sq. Ft.)

**Current Use** Airport Land

**Neighbourhood** not applicable



**Roll #** 3905

Legal Plan 912 2303, Block 1

Address 5719 – 6 Avenue

**Zoning** Airport District (AD)

**Area** 78.33 Hectares (8,431,371 Sq. Ft.)

**Current Use** Airport Land

Neighbourhood not applicable

Scale: 1:7000

Scale: 1:7000



**Roll #** 3910

Legal Plan 912 2303, Block PT1, Lot

Lease FB

Address 5747 – 6 Avenue

**Zoning** Airport District (AD)

**Area** 5.9 Hectares (631,110 Sq. Ft.)

**Current Use** Airport Land

Neighbourhood not applicable

#### RESIDENTIAL DISTRICTS

Total Residential Lots – 105

Surplus Lots – 90

"is a land use district intended to provide for the following residential spaces: single family residential (class a, b, c), low density multiple family residential, medium density multiple family residential"

#### Total Residential Lands – 105



917 Roll#

RESIDENTIAL - HEATHERWOOD

Plan 1494 AC, Block 34, Lot 17 Legal

**Address** 4916 – 6 Avenue

Zoning Single Family Residential (R-1B)

0.065 Hectares (7000 Sq. Ft.) Area

**Current Use** Vacant

Neighbourhood Heatherwood



Roll# 918

Plan 1494 AC, Block 34, Lot 18 Legal

Address VV – 6 Avenue

Zoning Single Family Residential (R-1B)

0.065 Hectares (7000 Sq. Ft.) Area

**Current Use** Vacant

Neighbourhood Heatherwood



Roll# 801

Plan 1494 AC, Block 29, Lot 1 Legal

**Address** 4840 – 5 Avenue

Zoning Medium Density Multi-Family

Residential (R-3)

0.065 Hectares (7000 Sq. Ft.) Area

**Current Use** Vacant

Neighbourhood Heatherwood



Roll# 802

Legal Plan 1494 AC, Block 29, Lot 2

**Address** 4834 – 5 Avenue

Zoning Medium Density Multi-Family

Residential (R-3)

0.065 Hectares (7000 Sq. Ft.) Area

Current Use Vacant / Encroached

Total Residential Lands – 105



Roll# 1181

RESIDENTIAL - HEATHERWOOD

Plan 3364 AC, Block 48, Lot 1 Legal

4740 – 8 Avenue **Address** 

Zoning Single Family Residential (R-1B)

0.065 Hectares (7000 Sq. Ft.) Area

**Current Use** Vacant

Neighbourhood Heatherwood



Roll# 1215

Legal Plan 3364 AC, Block 49, Lot 11

**Address** not available

Zoning Single Family Residential (R-1B)

not available Area

**Current Use** Vacant

Neighbourhood Heatherwood



Roll# 1211

Legal Plan 3364 AC, Block 49, Lot 10

**Address** not available

Zoning Single Family Residential (R-1B)

not available Area

**Current Use** Access way

Neighbourhood Heatherwood



Roll# 815

Legal Plan 1494 AC, Block 29, Lot 15

Address 4817 – 6 Avenue

Zoning Single Family Residential (R-1B)

Area 0.065 Hectares (7000 Sq. Ft.)

**Current Use** Existing Residence

## RESIDENTIAL — HILLENDALE Total Residential Lands – 105



**Roll #** 12213

**Legal** Plan 062 2166, Block 4, Lot 14

Address 1610 – 41A Street

**Zoning** Single Family Residential (R-1B)

**Area** 0.08 Hectares (8659 Sq. Ft.)

**Current Use** Existing Residence

**Neighbourhood** Hillendale



**Roll #** 12108

**Legal** Plan 062 2166, Block 2, Lot 10

Address 1515 – 41 Street

**Zoning** Single Family Residential (R-1B)

**Area** 0.067 Hectares (7212 Sq. Ft.)

**Current Use** Vacant

**Neighbourhood** Hillendale



**Roll #** 12110

**Legal** Plan 062 2166, Block 2, Lot 12

Address 1507 – 41 Street

**Zoning** Single Family Residential (R-1B)

**Area** 0.065 Hectares (7068 Sq. Ft.)

**Current Use** Vacant

**Neighbourhood** Hillendale

Total Residential Lands – 105



Roll# 1749

RESIDENTIAL - JUBILEE

Plan 6384 AC, Block 76, Lot 9 Legal

**Address** not available

Zoning Single Family Residential (R-1B)

Area 0.057 Hectares (6140 Sq. Ft.)

Current Use Vacant / Encroached

**Neighbourhood** Jubilee



Roll# 5316

Legal Plan 2071 AC, Block 5, Lots 16-18

Address VV – 17 Avenue

Zoning Single Family Residential (R-1B)

Area 0.11 Hectares (12,090 Sq. Ft.)

Current Use Well #2

**Neighbourhood** Jubilee

Surplus Land



5319 Roll#

Plan 2071 AC, Block 5, Lot 19 Legal

VV – 17 Avenue **Address** 

Single Family Residential (R-1B) Zoning

0.04 Hectares (4030 Sq. Ft.) Area

**Current Use** Vacant

**Neighbourhood** Jubilee

#### Total Residential Lands – 105



**Roll #** 3200

RESIDENTIAL - GRIFFITHS PARK

Legal Plan 6384 AC, Lot OT

**Address** not available

**Zoning** Single Family Residential (R-1B)

**Area** 0.08 Hectares (8579 Sq. Ft.)

**Current Use** Vacant / Road Closure

**Neighbourhood** Griffiths Park



**Roll #** 2370

Legal Plan 505 KS, Lot OT

**Address** not available

**Zoning** Single Family Residential (R-1B)

**Area** 0.002 Hectares (225 Sq. Ft.)

**Current Use** Road Closure

**Neighbourhood** Griffiths Park

Sr. No.	Roll #	Legal (Plan, Block, Lot)	Address	Zoning	Area (Square Feet)	Current Use	Neighbourhood
1	3659	122 4721 6 109		High Density Multi Family Residential (R-4)	63,926	Vacant	HILLENDALE II
2	3608	122 4721 4 74	4311 17 AVENUE	Single Family Residential (R-1B)	9,255	Vacant	HILLENDALE PHASE II
3	3552	122 4721 5 2	4205 15 AVENUE	Single Family Residential (R-1B)	7,624	Vacant	HILLENDALE II
4	3553	122 4721 3 61	4206 15 AVENUE	Single Family Residential (R-1B)	10,070	Vacant	HILLENDALE II
5	3554	122 4721 5 3	4209 15 AVENUE	Single Family Residential (R-1B)	7,540	Vacant	HILLENDALE II
6	3555	122 4721 5 4	4213 15 AVENUE	Single Family Residential (R-1B)	7,801	Vacant	HILLENDALE II
7	3556	122 4721 5 5	4301 15 AVENUE	Single Family Residential (R-1B)	7,593	Vacant	HILLENDALE II
8	3557	122 4721 5 6	4305 15 AVENUE	Single Family Residential (R-1B)	10,115	Vacant	HILLENDALE II
9	3558	122 4721 5 7	4309 15 AVENUE	Single Family Residential (R-1B)	11,792	Vacant	HILLENDALE II
10	3559	122 4721 5 8	4313 15 AVENUE	Single Family Residential (R-1B)	8,837	Vacant	HILLENDALE II
11	3560	122 4721 5 9	4317 15 AVENUE	Single Family Residential (R-1B)	8,749	Vacant	HILLENDALE II
12	3561	122 4721 5 10	4321 15 AVENUE	Single Family Residential (R-1B)	8,660	Vacant	HILLENDALE II

All Lands Listed Above Are Surplus (1 – 12 of 89)

Sr. No.	Roll #	Legal (Plan, Block, Lot)	Address	Zoning	Area (Square Feet)	Current Use	Neighbourhood
13	3562	122 4721 5 11	4325 15 AVENUE	Single Family Residential (R-1B)	8,572	Vacant	HILLENDALE II
14	3563	122 4721 5 12	4329 15 AVENUE	Single Family Residential (R-1B)	8,483	Vacant	HILLENDALE II
15	3564	122 4721 5 13	4333 15 AVENUE	Single Family Residential (R-1B)	8,395	Vacant	HILLENDALE II
16	3565	122 4721 5 14	4337 15 AVENUE	Single Family Residential (R-1B)	8,306	Vacant	HILLENDALE II
17	3566	122 4721 5 15	4341 15 AVENUE	Single Family Residential (R-1B)	9,429	Vacant	HILLENDALE II
18	3568	122 4721 4 88	4346 15 AVENUE	Single Family Residential (R-1B)	9,872	Vacant	HILLENDALE II
19	3569	122 4721 5 17	4349 15 AVENUE	Single Family Residential (R-1B)	8,396	Vacant	HILLENDALE II
20	3570	122 4721 5 18	4353 15 AVENUE	Single Family Residential (R-1B)	8,396	Vacant	HILLENDALE II
21	3571	122 4721 5 19	4357 15 AVENUE	Single Family Residential (R-1B)	8,396	Vacant	HILLENDALE II
22	3573	122 4721 5 21	4365 15 AVENUE	Single Family Residential (R-1B)	8,396	Vacant	HILLENDALE II
23	3574	122 4721 5 22	4369 15 AVENUE	Single Family Residential (R-1B)	8,396	Vacant	HILLENDALE II
24	3575	122 4721 5 23	4401 15 AVENUE	Single Family Residential (R-1B)	8,396	Vacant	HILLENDALE II

All Lands Listed Above Are Surplus (13 – 24 of 89)

Sr. No.	Roll #	Legal (Plan, Block, Lot)	Address	Zoning	Area (Square Feet)	Current Use	Neighbourhood
25	3576	122 4721 5 24	4405 15 AVENUE	Single Family Residential (R-1B)	8,396	Vacant	HILLENDALE II
26	3577	122 4721 5 33	4408 15 AVENUE	Single Family Residential (R-1B)	7,768	Vacant	HILLENDALE II
27	3578	122 4721 5 25	4409 15 AVENUE	Single Family Residential (R-1B)	8,314	Vacant	HILLENDALE II
28	3579	122 4721 5 32	4412 15 AVENUE	Single Family Residential (R-1B)	9,232	Vacant	HILLENDALE II
29	3581	122 4721 5 31	4416 15 AVENUE	Single Family Residential (R-1B)	10,648	Vacant	HILLENDALE II
30	3582	122 4721 5 27	4417 15 AVENUE	Single Family Residential (R-1B)	10,005	Vacant	HILLENDALE II
21	3583	122 4721 5 30	4420 15 AVENUE	Single Family Residential (R-1B)	8,639	Vacant	HILLENDALE II
32	3584	122 4721 5 28	4421 15 AVENUE	Single Family Residential (R-1B)	8,747	Vacant	HILLENDALE II
33	3585	122 4721 5 29	4425 15 AVENUE	Single Family Residential (R-1B)	10,759	Vacant	HILLENDALE II
34	3586	122 4721 5 34	1606 44 STREET	Single Family Residential (R-1B)	8,533	Vacant	HILLENDALE II
35	3587	122 4721 5 35	1610 44 STREET	Single Family Residential (R-1B)	7,589	Vacant	HILLENDALE II
36	3588	122 4721 5 36	1702 44 STREET	Single Family Residential (R-1B)	8,259	Vacant	HILLENDALE II

All Lands Listed Above Are Surplus (25 – 36 of 89)

18

## RESIDENTIAL - HILLENDALE

Sr. No.	Roll #	Legal (Plan, Block, Lot)	Address	Zoning	Area (Square Feet)	Current Use	Neighbourhood
37	3589	122 4721 5 37	1706 44 STREET	Single Family Residential (R-1B)	8,607	Vacant	HILLENDALE II
38	3604	122 4721 2 48	4302 17 AVENUE	Single Family Residential (R-1B)	8,100	Vacant	HILLENDALE II
39	3605	122 4721 2 47	4306 17 AVENUE	Single Family Residential (R-1B)	8,436	Vacant	HILLENDALE II
40	3606	122 4721 4 73	4307 17 AVENUE	Single Family Residential (R-1B)	9,253	Vacant	HILLENDALE II
41	3607	122 4721 2 46	4310 17 AVENUE	Single Family Residential (R-1B)	6,452	Vacant	HILLENDALE II
42	3609	122 4721 2 45	4314 17 AVENUE	Single Family Residential (R-1B)	7,530	Vacant	HILLENDALE II
43	3610	122 4721 4 75	4315 17 AVENUE	Single Family Residential (R-1B)	9,269	Vacant	HILLENDALE II
44	3611	122 4721 2 44	4318 17 AVENUE	Single Family Residential (R-1B)	7,531	Vacant	HILLENDALE II
45	3612	122 4721 4 76	4319 17 AVENUE	Single Family Residential (R-1B)	9,287	Vacant	HILLENDALE II
46	3613	122 4721 2 43	4322 17 AVENUE	Single Family Residential (R-1B)	7,533	Vacant	HILLENDALE II
47	3614	122 4721 4 77	4323 17 AVENUE	Single Family Residential (R-1B)	9,301	Vacant	HILLENDALE II
48	3615	122 4721 2 42	4326 17 AVENUE	Single Family Residential (R-1B)	7,427	Vacant	HILLENDALE II

All Lands Listed Above Are Surplus (37 – 48 of 89)

Sr. No.	Roll #	Legal (Plan, Block, Lot)	Address	Zoning	Area (Square Feet)	Current Use	Neighbourhood
49	3616	122 4721 4 78	4327 17 AVENUE	Single Family Residential (R-1B)	9,316	Vacant	HILLENDALE II
50	3617	122 4721 2 41	4330 17 AVENUE	Single Family Residential (R-1B)	7,536	Vacant	HILLENDALE II
51	3618	122 4721 4 79	4331 17 AVENUE	Single Family Residential (R-1B)	9,330	Vacant	HILLENDALE II
52	3619	122 4721 2 40	4334 17 AVENUE	Single Family Residential (R-1B)	7,623	Vacant	HILLENDALE II
53	3620	122 4721 4 80	4335 17 AVENUE	Single Family Residential (R-1B)	9,345	Vacant	HILLENDALE II
54	3621	122 4721 2 39	4338 17 AVENUE	Single Family Residential (R-1B)	7,554	Vacant	HILLENDALE II
55	3622	122 4721 4 81	4339 17 AVENUE	Single Family Residential (R-1B)	9,359	Vacant	HILLENDALE II
56	3623	122 4721 2 38	4342 17 AVENUE	Single Family Residential (R-1B)	10,718	Vacant	HILLENDALE II
57	3624	122 4721 4 82	1607 44 STREET	Single Family Residential (R-1B)	13,505	Vacant	HILLENDALE II
58	3625	122 4721 4 87	1501 43B STREET	Single Family Residential (R-1B)	9,215	Vacant	HILLENDALE II
59	3626	122 4721 4 83	1504 43B STREET	Single Family Residential (R-1B)	9,764	Vacant	HILLENDALE II
60	3627	122 4721 4 86	1505 43B STREET	Single Family Residential (R-1B)	9,244	Vacant	HILLENDALE II

All Lands Listed Above Are Surplus (49 – 60 of 89)

Sr. No.	Roll #	Legal (Plan, Block, Lot)	Address	Zoning	Area (Square Feet)	Current Use	Neighbourhood
61	3628	122 4721 4 84	1508 43B STREET	Single Family Residential (R-1B)	9,675	Vacant	HILLENDALE II
62	3629	122 4721 4 85	1509 43B STREET	Single Family Residential (R-1B)	10,610	Vacant	HILLENDALE II
63	3630	122 4721 4 94	4316 15 AVENUE	Single Family Residential (R-1B)	12,399	Vacant	HILLENDALE II
64	3631	122 4721 4 93	1507 43A STREET	Single Family Residential (R-1B)	9,135	Vacant	HILLENDALE II
65	3632	122 4721 4 90	1510 43A STREET	Single Family Residential (R-1B)	12,146	Vacant	HILLENDALE II
66	3633	122 4721 4 92	1511 43A STREET	Single Family Residential (R-1B)	8,836	Vacant	HILLENDALE II
67	3634	122 4721 4 89	1514 43A STREET	Single Family Residential (R-1B)	7,840	Vacant	HILLENDALE II
68	3635	122 4721 4 91	1515 43A STREET	Single Family Residential (R-1B)	8,839	Vacant	HILLENDALE II
69	3636	122 4721 4 62	1504 43 STREET	Single Family Residential (R-1B)	10,469	Vacant	HILLENDALE II
70	3637	122 4721 3 60	1507 43 STREET	Single Family Residential (R-1B)	9,239	Vacant	HILLENDALE II
71	3638	122 4721 4 63	1508 43 STREET	Single Family Residential (R-1B)	7,802	Vacant	HILLENDALE II
72	3639	122 4721 3 59	1511 43 STREET	Single Family Residential (R-1B)	8,868	Vacant	HILLENDALE II

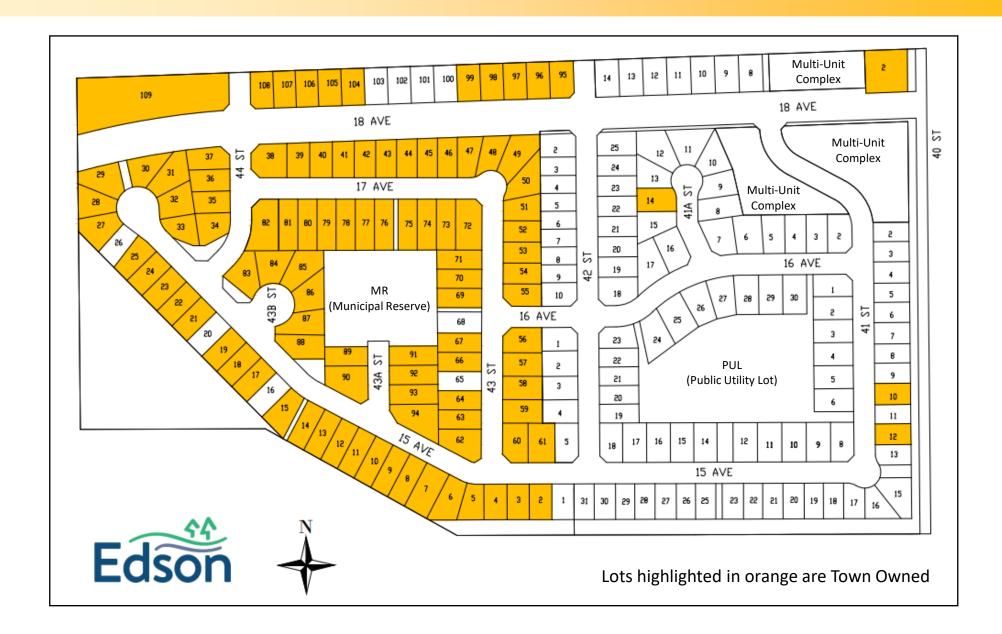
All Lands Listed Above Are Surplus (61 – 72 of 89)

Sr. No.	Roll #	Legal (Plan, Block, Lot)	Address	Zoning	Area (Square Feet)	Current Use	Neighbourhood
73	3640	122 4721 4 64	1512 43 STREET	Single Family Residential (R-1B)	7,848	Vacant	HILLENDALE II
74	3641	122 4721 3 58	1515 43 STREET	Single Family Residential (R-1B)	8,799	Vacant	HILLENDALE II
75	3643	122 4721 3 57	1519 43 STREET	Single Family Residential (R-1B)	9,807	Vacant	HILLENDALE II
76	3644	122 4721 4 66	1520 43 STREET	Single Family Residential (R-1B)	7,940	Vacant	HILLENDALE II
77	3645	122 4721 3 56	1523 43 STREET	Single Family Residential (R-1B)	9,024	Vacant	HILLENDALE II
78	3646	122 4721 4 67	1524 43 STREET	Single Family Residential (R-1B)	7,986	Vacant	HILLENDALE II
79	3648	122 4721 2 55	1601 43 STREET	Single Family Residential (R-1B)	7,702	Vacant	HILLENDALE II
80	3649	122 4721 4 69	1602 43 STREET	Single Family Residential (R-1B)	8,092	Vacant	HILLENDALE II
81	3650	122 4721 2 54	1605 43 STREET	Single Family Residential (R-1B)	7,534	Vacant	HILLENDALE II
82	3651	122 4721 4 70	1606 43 STREET	Single Family Residential (R-1B)	8,139	Vacant	HILLENDALE II
83	3652	122 4721 2 53	1609 43 STREET	Single Family Residential (R-1B)	7,534	Vacant	HILLENDALE II
84	3653	122 4721 4 71	1610 43 STREET	Single Family Residential (R-1B)	8,185	Vacant	HILLENDALE II

All Lands Listed Above Are Surplus (73 – 84 of 89)

Sr. No.	Roll #	Legal (Plan, Block, Lot)	Address	Zoning	Area (Square Feet)	Current Use	Neighbourhood
85	3654	122 4721 2 52	1613 43 STREET	Single Family Residential (R-1B)	7,534	Vacant	HILLENDALE II
86	3655	122 4721 4 72	1614 43 STREET	Single Family Residential (R-1B)	12,560	Vacant	HILLENDALE II
87	3656	122 4721 2 51	1617 43 STREET	Single Family Residential (R-1B)	8,342	Vacant	HILLENDALE II
88	3657	122 4721 2 50	1621 43 STREET	Single Family Residential (R-1B)	9,801	Vacant	HILLENDALE II
89	3658	122 4721 2 49	1625 43 STREET	Single Family Residential (R-1B)	11,423	Vacant	HILLENDALE II

All Lands Listed Above Are Surplus (85 – 89 of 89)



#### URBAN RESERVE

Total Urban Reserve Lots – 11

"is a land use district generally intended to reserve those areas within the Town that are rural/urban in character and density"

#### Total Urban Reserve Lands – 11



URBAN RESERVE

Roll # 20053

**Legal** NE-8-53-17-05

Address Not available

**Zoning** Urban Reserve

**Area** 3.55 Hectares (382,035 Sq. Ft.)

**Current Use** Billboard / Vacant / Tree Nursery

**Neighbourhood** Intersection HYW 16E & 70 St.



Scale: 1:7000

**Roll #** 20059

**Legal** NE-9-53-17-05

Address 1002 – 54 Street

**Zoning** Urban Reserve

**Area** 31.94 Hectares (3,438,313 Sq. Ft.)

**Current Use** Landfill

**Neighbourhood** Intersection TWP RD 532 & 54

St. South



**Roll #** 20109

**Legal** NW-15-53-17-05

Address Not Available

**Zoning** Urban Reserve

**Area** 3.64 Hectares (392,054 Sq. Ft.)

**Current Use** Vacant / Treed

**Neighbourhood** not applicable



Scale: 1:7000

**Roll #** 20128

**Legal** NW-17-53-17-05

Address Not available

**Zoning** Urban Reserve

**Area** 21.36 Hectares (2,299,179 Sq. Ft.)

**Current Use** Creek Runs Through / Treed

**Neighbourhood** North of Airport

#### URBAN RESERVE



**Roll #** 30777

**Legal** SW-24-53-17-05

Address Not available

**Zoning** Urban Reserve

**Area** 0.48 Hectares (51,403.05 Sq. Ft.)

**Current Use** Vacant / Treed

Neighbourhood HYW 16 and South of the

Water treatment plant



**Roll #** 3895

Legal Plan 832 0655, Block OT

Address Not available

**Zoning** Urban Reserve

**Area** 1.69 Hectares (181,652 Sq. Ft.)

**Current Use** Vacant / Treed

**Neighbourhood** not applicable



Roll # 8001

**Legal** NE-22-53-17-05

Address Not available

**Zoning** Urban Reserve

**Area** 10.24 Hectares (1,102,224 Sq. Ft.)

**Current Use** Vacant

**Neighbourhood** North of Hillendale



**Roll #** 8002

**Legal** NE-22-53-17-05

Address Not available

**Zoning** Urban Reserve

**Area** 6.84 Hectares (735,713 Sq. Ft.)

**Current Use** Vacant

**Neighbourhood** North of Hillendale

#### URBAN RESERVE Total Urban Reserve Lands – 11



Roll# 8016

Plan 162 2657, Block 1, Lot 4PUL Legal

**Address** Not available

Zoning **Urban Reserve** 

4.23 Hectares (455,313 Sq. Ft.) Area

**Current Use** Vacant / Treed

**Neighbourhood** South of the Hospital



8017 Roll#

Plan 162 2657, Block 1, Lot 5ER Legal

**Address** Not available

Zoning **Urban Reserve** 

Area 0.38 Hectares (40,903 Sq. Ft.)

**Current Use** Vacant / Treed

**Neighbourhood** South of the Hospital



8018 Roll#

Legal Plan 162 2657, Block 1, Lot 6MR

Not available **Address** 

Zoning **Urban Reserve** 

0.92 Hectares (99,028 Sq. Ft.) Area

**Current Use** Vacant / Treed

**Neighbourhood** South of the Hospital

#### PARKS & RECREATION

Total Parks & Recreation Lots – 171

The following Land-use designations apply:

- Parks & Recreation is a land use district generally intended to establish an area for the
  use and development of public areas to meet active or passive recreational and leisure
  pursuits;
- Municipal Reserve (MR) may only be used for a public park, public recreation area, school board purposes, or as a buffer; and
- Environmental Reserve (ER) must be left in its natural state or be used as a public park.



**Roll #** 1051

**Legal** Plan 852 2180, Block 47A, Lot 2

Address 4830 – 8 Avenue

**Zoning** Parks & Recreation

**Area** 0.58 Hectares (62,431 Sq. Ft.)

**Current Use** Millennium Park

Neighbourhood Heatherwood



**Roll #** 1065

Legal Plan 032 4601, Block 47A, Lot

8PUL

Address Not available

**Zoning** Parks & Recreation

**Area** 0.024 Hectares (2,619 Sq. Ft.)

**Current Use** Public Utility Lot

Neighbourhood Heatherwood



**Roll #** 1076

Legal Plan 032 4601, Block 47A, Lot

19PUL

Address Not available

**Zoning** Parks & Recreation

**Area** 0.025 Hectares (2,669 Sq. Ft.)

**Current Use** Public Utility Lot

Neighbourhood Heatherwood



**Roll #** 1165

Legal Plan 122 0006, Block 47A, Lot

5PUL

Address Not available

**Zoning** Parks & Recreation

**Area** 0.016 Hectares (1,737 Sq. Ft.)

**Current Use** Public Utility Lot

**Neighbourhood** Heatherwood



**Roll #** 1316

Legal Plan 102 4303, Block 47A, Lot

7PUL

**Address** Not available

**Zoning** Parks & Recreation

**Area** 0.022 Hectares (2,368 Sq. Ft.)

**Current Use** Public Utility Lot

Neighbourhood Heatherwood



**Roll #** 1317

Legal Plan 102 4303, Block 47A, Lot

8PUL

Address Not available

**Zoning** Parks & Recreation

**Area** 0.012 Hectares (1,292 Sq. Ft.)

**Current Use** Public Utility Lot

Neighbourhood Heatherwood



**Roll #** 1318

Legal Plan 102 4303, Block 47A, Lot

9PUL

Address Not available

**Zoning** Parks & Recreation

**Area** 0.031 Hectares (3,337 Sq. Ft.)

**Current Use** Public Utility Lot

Neighbourhood Heatherwood



**Roll #** 942

Legal Plan 75 NY, Block 36, Lot 4A

Address Not Available

**Zoning** Parks & Recreation

**Area** 0.065 Hectares (7,000 Sq. Ft.)

**Current Use** Creek Runs Through



**Roll #** 701

Legal Plan 1494 AC, Block 24, Lot 1-2

Address VV – 4 Avenue

**Zoning** Parks & Recreation

**Area** 0.13 Hectares (14,000 Sq. Ft.)

**Current Use** Creek Runs Through

Neighbourhood Heatherwood



**Roll #** 703

Legal Plan 1494 AC, Block 24, Lot 3 40'

OF

Address VV – 4 Avenue

**Zoning** Parks & Recreation

**Area** 0.052 Hectares (5,600 Sq. Ft.)

**Current Use** Vacant / Encroachment

Neighbourhood Heatherwood



**Roll #** 720

Legal Plan 1494 AC, Block 24, Lot 20

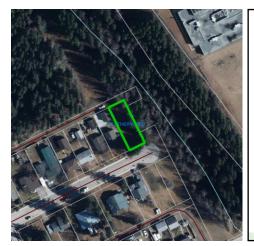
Address VV – 5 Avenue

**Zoning** Parks & Recreation

**Area** 0.065 Hectares (7,000 Sq. Ft.)

**Current Use** Creek Runs Through

Neighbourhood Heatherwood



**Roll #** 1689

Legal Plan 6384 A C, Block 73, Lot 9

Address Not Available

**Zoning** Parks & Recreation

**Area** 0.065 Hectares (7,000 Sq. Ft.)

**Current Use** Vacant / Town Infrastructure

Plan 5915 M C, Block 75, Lot 3

#### PARKS & RECREATION - HEATHERWOOD



**Roll #** 1690

Legal Plan 5915 M C, Block 75, Lot 2U

Address Not Available

**Zoning** Parks & Recreation

**Area** 0.304 Hectares (32,722 Sq. Ft.)

**Current Use** Public Utility Lot

Neighbourhood Heatherwood



Address 1021 – 49 Street

Roll#

Legal

**Zoning** Parks & Recreation

1701

**Area** 3.04 Hectares (327,223 Sq. Ft.)

**Current Use** Leisure Centre

Neighbourhood Heatherwood



**Roll #** 1807

**Legal** Plan 6384 A C, Block 79, Lot 7-20

Address 4910 – 11 Avenue

**Zoning** Parks & Recreation

**Area** 0.88 Hectares (94,500 Sq. Ft.)

**Current Use** Water Tower Park

Neighbourhood Heatherwood



**Roll #** 1166

Legal Plan 122 0006, Block 47A, Lot

6PUL

**Address** Not available

**Zoning** Parks & Recreation

**Area** 0.011 Hectares (1,209 Sq. Ft.)

32

**Current Use** Public Utility Lot



**Roll #** 943

Legal Plan 1494 AC, Block 36, Lot 2 PT &

3

Address Not Available

**Zoning** Parks & Recreation

**Area** 0.065 Hectares (6,997 Sq. Ft.)

**Current Use** Creek Runs Through

Neighbourhood Heatherwood



Scale: 1:5000

**Roll #** 4564

Legal Plan 832 2323, Block 5, Lot MR

**Address** Not Available

**Zoning** Parks & Recreation

**Area** 2.89 Hectares (311,077 Sq. Ft.)

**Current Use** Municipal Reserve

**Neighbourhood** Heatherwood

#### PARKS & RECREATION - HILLENDALE



Roll # 12122

Legal Plan 062 2166, Block 2, Lot 24PUL

Address Not available

**Zoning** Parks & Recreation

**Area** 0.020 Hectares (2,164 Sq. Ft.)

**Current Use** Public Utility Lot

Neighbourhood Hillendale



**Roll #** 12152

Legal Plan 062 2166, Block 5, Lot 7PUL

Address Not available

**Zoning** Parks & Recreation

**Area** 0.021 Hectares (2,260 Sq. Ft.)

**Current Use** Public Utility Lot

Neighbourhood Hillendale



**Roll #** 12236

**Legal** Plan 062 2166, Block 3, Lot 13PUL

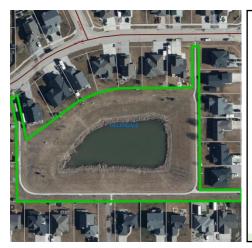
Address Not available

**Zoning** Parks & Recreation

**Area** 0.056 Hectares (5,974 Sq. Ft.)

**Current Use** Public Utility Lot

Neighbourhood Hillendale



**Roll #** 12254

Legal Plan 062 2166, Block 3, Lot 7PUL

Address VV – 41 Street

**Zoning** Parks & Recreation

**Area** 1.56 Hectares (167,917 Sq. Ft.)

**Current Use** Public Utility Lot

Neighbourhood Hillendale

#### PARKS & RECREATION - HILLENDALE



Scale: 1:5000

**Roll #** 12255

Legal Plan 062 2166, Block 2, Lot 32MR

Address Not available

**Zoning** Parks & Recreation

**Area** 0.79 Hectares (85,035 Sq. Ft.)

**Current Use** Municipal Reserve

Neighbourhood Hillendale



**Roll #** 12256

Legal Plan 062 2166, Block 4, Lot 26MR

Address Not available

**Zoning** Parks & Recreation

**Area** 0.061 Hectares (6,516 Sq. Ft.)

**Current Use** Municipal Reserve

Neighbourhood Hillendale



**Roll #** 12257

Legal Plan 062 2166, Block 5, Lot 1MR

Address Not Available

**Zoning** Parks & Recreation

**Area** 0.031 Hectares (3,290 Sq. Ft.)

**Current Use** Municipal Reserve

Neighbourhood Hillendale



**Roll #** 12258

Legal Plan 062 2166, Block 6, Lot 1MR

Address Not available

**Zoning** Parks & Recreation

**Area** 0.01 Hectares (937 Sq. Ft.)

**Current Use** Municipal Reserve

Neighbourhood Hillendale

#### Total Parks & Recreation Lands – 171

#### PARKS & RECREATION - HILLENDALE



**Roll #** 3661

Legal Plan 122 4721, Block 4, Lot

115MR

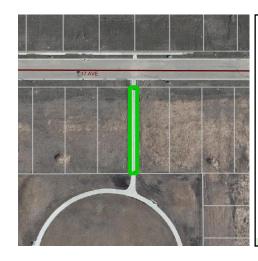
Address 4342 – 15 Avenue

**Zoning** Parks & Recreation

**Area** 0.059 Hectares (6,340 Sq. Ft.)

**Current Use** Municipal Reserve

Neighbourhood Hillendale



**Roll #** 3662

Legal Plan 122 4721, Block 4, Lot

117PUL

Address 4317 – 17 Avenue

**Zoning** Parks & Recreation

**Area** 0.019 Hectares (2,060 Sq. Ft.)

**Current Use** Public Utility Lot

Neighbourhood Hillendale



**Roll #** 3663

Legal Plan 122 4721, Block 5, Lot

111PUL

Address 4339 – 15 Avenue

**Zoning** Parks & Recreation

**Area** 0.017 Hectares (1,847 Sq. Ft.)

**Current Use** Public Utility Lot

Neighbourhood Hillendale



**Roll #** 3664

Legal Plan 122 4721, Block 5, Lot

113MR

Address 1602 – 44 Street

**Zoning** Parks & Recreation

**Area** 0.074 Hectares (8,012 Sq. Ft.)

36

**Current Use** Municipal Reserve

Neighbourhood Hillendale

#### PARKS & RECREATION - HILLENDALE



Scale: 1:5000

Roll# 3665

Plan 122 4721, Block 5, Lot Legal

116MR

**Address** Not Available

Zoning Parks & Recreation

0.18 Hectares (19,193 Sq. Ft.) Area

**Current Use** Municipal Reserve

Neighbourhood Hillendale



Scale: 1:5000



Roll# 3666

Plan 122 4721, Block 4, Lot Legal

119MR

**Address** 1516 – 43a Street

Zoning Parks & Recreation

0.95 Hectares (101,930 Sq. Ft.) Area

**Current Use** Municipal Reserve

Neighbourhood Hillendale



Roll# 3667

Plan 122 4721, Block 4, Lot Legal

118PUL

**Address** 1532 – 43 Street

Parks & Recreation Zoning

0.017 Hectares (1,789 Sq. Ft.) Area

**Current Use** Public Utility Lot

Neighbourhood Hillendale



Roll# 3668

Legal Plan 122 4721, Block 5, Lot

112PUL

**Address** 4422 – 15 Avenue

Parks & Recreation Zoning

0.023 Hectares (2,424 Sq. Ft.) Area

**Current Use** Public Utility Lot

Neighbourhood Hillendale

#### PARKS & RECREATION - HILLENDALE



**Roll #** 3669

Legal Plan 142 2011, Block 5, Lot

121MR

Address Not Available

**Zoning** Parks & Recreation

**Area** 0.04 Hectares (4,306 Sq. Ft.)

**Current Use** Road Closure

Neighbourhood Hillendale



Scale: 1:3000

**Roll #** 3670

Legal Plan 142 2011, Block 2, Lot

120MR


Address Not Available

**Zoning** Parks & Recreation

**Area** 0.079 Hectares (8,504 Sq. Ft.)

**Current Use** Road Closure

Neighbourhood Hillendale



**Roll #** 3660

Legal Plan 122 4721, Block 4, Lot

114MR

Address 1502 – 43b Street

**Zoning** Parks & Recreation

**Area** 0.023 Hectares (2,428 Sq. Ft.)

**Current Use** Municipal Reserve

Neighbourhood Hillendale



**Roll #** 12112

Legal Plan 062 2166, Block 2, Lot 14PUL

Address Not available

**Zoning** Parks & Recreation

**Area** 0.036 Hectares (3,877 Sq. Ft.)

**Current Use** Public Utility Lot

Neighbourhood Hillendale

#### PARKS & RECREATION - GRIFFITHS PARK



**Roll #** 2562

**Legal** Plan 6384 AC, Block 116, Lot

2,3,5,7,8

Address VV – 4 Avenue

**Zoning** Parks & Recreation

**Area** 0.31 Hectares (32,955 Sq. Ft.)

**Current Use** Creek Runs Through

**Neighbourhood** Griffiths Park



**Roll #** 2563

Legal Plan 6384 AC, Block 116, Lot 6

Address VV – 4 Avenue

**Zoning** Parks & Recreation

**Area** 0.049 Hectares (5,256 Sq. Ft.)

**Current Use** Creek Runs Through

**Neighbourhood** Griffiths Park



**Roll #** 2565

Legal Plan 6384 AC, Block 116, Lot 4

Address Not Available

**Zoning** Parks & Recreation

**Area** 0.065 Hectares (7,000 Sq. Ft.)

Current Use Vacant / Skateboard Park Area

**Neighbourhood** Griffiths Park



**Roll #** 2569

**Legal** Plan 6384 AC, Block 116, Lot 9-10

Address Not Available

**Zoning** Parks & Recreation

**Area** 0.13 Hectares (14,000 Sq. Ft.)

**Current Use** Vacant / Skateboard Park Area

**Neighbourhood** Griffiths Park

#### PARKS & RECREATION - GRIFFITHS PARK



**Roll #** 2200

Legal Plan 5174 R S, Block 8, Lot 1-U

Address Not Available

**Zoning** Parks & Recreation

**Area** 0.12 Hectares (12,740 Sq. Ft.)

**Current Use** Back alley / Encroachment

**Neighbourhood** Griffiths Park



**Roll #** 2213

**Legal** Plan 5174 R S, Block 8, Lot 13-U

**Address** Not Available

**Zoning** Parks & Recreation

**Area** 0.02 Hectares (2,362 Sq. Ft.)

**Current Use** Sideway

**Neighbourhood** Griffiths Park



**Roll #** 2229

Legal Plan 5174 R S, Block 8, Lot 29-U

Address Not Available

**Zoning** Parks & Recreation

**Area** 0.14 Hectares (14,811 Sq. Ft.)

**Current Use** Back alley / Encroachment

**Neighbourhood** Griffiths Park



**Roll #** 2250

Legal Plan 5174 R S, Block 9, Lot 10-U

**Address** Not Available

**Zoning** Parks & Recreation

**Area** 0.12 Hectares (12,633 Sq. Ft.)

**Current Use** Back alley / Encroachment

**Neighbourhood** Griffiths Park

#### Total Parks & Recreation Lands – 171

#### PARKS & RECREATION - GRIFFITHS PARK



**Roll #** 2266

Legal Plan 5174 RS, Block 10, Lot 16-U

Address Not Available

**Zoning** Parks & Recreation

**Area** 0.13 Hectares (14,376 Sq. Ft.)

**Current Use** Back alley / Encroachment

**Neighbourhood** Griffiths Park



Scale: 1:2000

**Roll #** 6216

**Legal** Plan 772 2207, Block 9, Lot 26-U

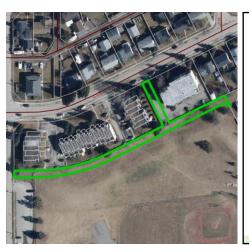
Address Not Available

**Zoning** Parks & Recreation

**Area** 0.18 Hectares (19,027 Sq. Ft.)

**Current Use** Back alley / Encroachment

**Neighbourhood** Griffiths Park



Roll # 2327

Legal Plan 2345 T R, Block 9, Lot 18-

U&31-U

Address Not Available

**Zoning** Parks & Recreation

**Area** 0.15 Hectares (16,038 Sq. Ft.)

**Current Use** Back alley

**Neighbourhood** Griffiths Park



**Roll #** 2561

Legal Plan 6384 A C, Block 116, Lot 1

Address 5402 – 4 Avenue

**Zoning** Parks & Recreation

**Area** 0.065 Hectares (7,000 Sq. Ft.)

**Current Use** Vacant / Skateboard Park Area

**Neighbourhood** Griffiths Park

#### Total Parks & Recreation Lands – 171

#### PARKS & RECREATION - GRIFFITHS PARK



**Roll #** 2570

Legal Plan 6384 AC, Block 116, Lot 11

Address Not Available

**Zoning** Parks & Recreation

**Area** 0.065 Hectares (7,000 Sq. Ft.)

Current Use Vacant / Skateboard Park Area

**Neighbourhood** Griffiths Park



**Roll #** 2571

Legal Plan 6384 AC, Block 116, Lot 12

Address Not Available

**Zoning** Parks & Recreation

**Area** 0.065 Hectares (7,000 Sq. Ft.)

Current Use Vacant / Skateboard Park Area

**Neighbourhood** Griffiths Park



**Roll #** 2573

Legal Plan 6384 AC, Block 116, Lot 13

Address Not Available

**Zoning** Parks & Recreation

**Area** 0.065 Hectares (7,000 Sq. Ft.)

**Current Use** Vacant / Skateboard Park Area

**Neighbourhood** Griffiths Park



**Roll #** 2574

Legal Plan 6384 AC, Block 116, Lot 14

**Address** Not Available

**Zoning** Parks & Recreation

**Area** 0.065 Hectares (7,000 Sq. Ft.)

**Current Use** Creek Runs Through

**Neighbourhood** Griffiths Park

#### PARKS & RECREATION - GRIFFITHS PARK



**Roll #** 2005

Legal Plan 4467 N Y, Block 4, Lot 25-U

Address Not Available

**Zoning** Parks & Recreation

**Area** 0.080 Hectares (8,580 Sq. Ft.)

**Current Use** Vacant / Encroachment

**Neighbourhood** Griffiths Park



**Roll #** 2093

Legal Plan 4467 N Y, Block 6, Lot 18-U

Address Not Available

**Zoning** Parks & Recreation

**Area** 0.023 Hectares (2,515 Sq. Ft.)

**Current Use** Vacant / Side alley

**Neighbourhood** Griffiths Park



**Roll #** 2126

Legal Plan 4467 N Y, Block 6, Lot R-1

Address Not Available

**Zoning** Parks & Recreation

**Area** 0.43 Hectares (45,738 Sq. Ft.)

**Current Use** Park

**Neighbourhood** Griffiths Park



Scale: 1:7000

**Roll #** 2181

Legal Plan 4466 N Y, Block A

Address 5414 – 6 Avenue

**Zoning** Parks & Recreation

**Area** 24.99 Hectares (2,689,901 Sq. Ft.)

**Current Use** Griffiths Park

**Neighbourhood** Griffiths Park

## PARKS & RECREATION - GRIFFITHS PARK



**Roll #** 2000

Legal Plan 4467 N Y, Block 4, Lot 20-U

Address Not Available

**Zoning** Parks & Recreation

**Area** 0.022 Hectares (2,400 Sq. Ft.)

**Current Use** Vacant / Encroachment

**Neighbourhood** Griffiths Park



**Roll #** 12040

Legal Plan 4467 N Y, Block 5, Lot 10-U

**Address** Not available

**Zoning** Parks & Recreation

**Area** 0.022 Hectares (2,400 Sq. Ft.)

**Current Use** Encroachment

**Neighbourhood** Griffiths Park



**Roll #** 2575

Legal Plan 6384 AC, Block 116, Lot 15

Address Not Available

**Zoning** Parks & Recreation

**Area** 0.065 Hectares (7,000 Sq. Ft.)

**Current Use** Parkland / Creek Runs Through

**Neighbourhood** Griffiths Park



Scale: 1:5000

**Roll #** 2586

Legal Plan 752, Block 0058, Lot 117 A

Address 5411 – 6 Avenue

**Zoning** Parks & Recreation

**Area** 0.64 Hectares (68,889 Sq. Ft.)

**Current Use** BMX Track & Fence

**Neighbourhood** Griffiths Park

#### PARKS & RECREATION - SPIKE ISLAND



**Roll #** 4016

**Legal** Plan 802 2726, Block 198, Lot

9MR

Address Not Available

**Zoning** Parks & Recreation

**Area** 0.045 Hectares (4,844 Sq. Ft.)

**Current Use** Municipal Reserve

Neighbourhood Spike Island



**Roll #** 4018

**Legal** Plan 802 2726, Block 198, Lot

8MR

Address Not Available

**Zoning** Parks & Recreation

**Area** 0.045 Hectares (4,792 Sq. Ft.)

**Current Use** Municipal Reserve

Neighbourhood Spike Island



**Roll #** 4031

**Legal** Plan 802 2726, Block 199, Lot

5MR

Address Not Available

**Zoning** Parks & Recreation

**Area** 0.045 Hectares (4,792 Sq. Ft.)

**Current Use** Municipal Reserve

Neighbourhood Spike Island



**Roll #** 4032

**Legal** Plan 802 2726, Block 199, Lot

6MR

Address Not Available

**Zoning** Parks & Recreation

**Area** 0.045 Hectares (4,792 Sq. Ft.)

45

**Current Use** Municipal Reserve

Neighbourhood Spike Island

#### PARKS & RECREATION - SPIKE ISLAND



**Roll #** 4128

**Legal** Plan 802 2726, Block 202, Lot

15PL

Address 301 – 63 Street

**Zoning** Parks & Recreation

**Area** 0.16 Hectares (16,988 Sq. Ft.)

**Current Use** Glenwood Reservoir

Neighbourhood Spike Island



**Roll #** 4130

**Legal** Plan 802 2726, Block 202, Lot

16MR

Address Not Available

**Zoning** Parks & Recreation

**Area** 0.016 Hectares (1,742 Sq. Ft.)

**Current Use** Municipal Reserve

Neighbourhood Spike Island



**Roll #** 4131

**Legal** Plan 802 2726, Block 202, Lot

17MR

Address Not Available

**Zoning** Parks & Recreation

**Area** 0.15 Hectares (16,117 Sq. Ft.)

**Current Use** Municipal Reserve

Neighbourhood Spike Island



**Roll #** 3908

Legal Plan 142 0537, Block 1, Lot 1MR

Address Not Available

**Zoning** Parks & Recreation

**Area** 0.065 Hectares (6,997 Sq. Ft.)

**Current Use** Municipal Reserve

Neighbourhood Spike Island

Scale: 1:2000 Scale: 1:2000

#### PARKS & RECREATION - SPIKE ISLAND



Roll# 4033

Plan 802 2726, Block 200, Lot Legal

13MR

**Address** Not Available

Zoning Parks & Recreation

Area 0.17 Hectares (18,295 Sq. Ft.)

**Current Use** Municipal Reserve

Neighbourhood Spike Island





Roll# 3809

Plan 762 1983, Block A, Lot 15U Legal

**Address** Not Available

Parks & Recreation Zoning

0.25 Hectares (27,007 Sq. Ft.) Area

**Current Use** Airport District Buffer

Neighbourhood Spike Island



Scale: 1:5000



Roll# 4034

Plan 802 2726, Block 200, Lot Legal

12MR

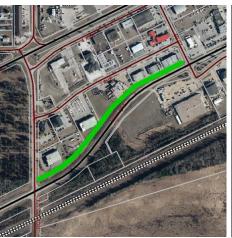
**Address** Not Available

Zoning Parks & Recreation

0.23 Hectares (24,394 Sq. Ft.) Area

**Current Use** Municipal Reserve

Neighbourhood Spike Island



Roll# 4084

Legal Plan 802 2726, Block 201, Lot

10MR

**Address** Not Available

Parks & Recreation Zoning

0.16 Hectares (17,424 Sq. Ft.) Area

**Current Use** Municipal Reserve

Neighbourhood Spike Island

Scale: 1:7000 Scale: 1:5000

#### PARKS & RECREATION - GLENWOOD



. . . . . . . .

Roll#

Legal Plan 3344 TR, Block 11, Lot 4R

Address Not Available

**Zoning** Parks & Recreation

20355

**Area** 0.38 Hectares (40,903 Sq. Ft.)

Current Use Road R/W

Neighbourhood Glenwood

Scale: 1:2000



**Roll #** 20402

Legal Plan 782 2748, Block 10, Lot MR3

Address Not Available

**Zoning** Parks & Recreation

**Area** 0.73 Hectares (78,577 Sq. Ft.)

**Current Use** Municipal Reserve

Neighbourhood Glenwood



**Roll #** 20401

Legal Plan 782 2748, Block 10, Lot ER2

Address Not Available

**Zoning** Parks & Recreation

**Area** 0.53 Hectares (57,049 Sq. Ft.)

**Current Use** Environmental Reserve

Neighbourhood Glenwood



**Roll #** 20403

Legal Plan 782 2748, Block 10, Lot U5

Address Not Available

**Zoning** Parks & Recreation

**Area** 0.073 Hectares (7,902 Sq. Ft.)

**Current Use** Encroachment

Neighbourhood Glenwood

#### Total Parks & Recreation Lands – 171

## PARKS & RECREATION - GLENWOOD



Scale: 1:2000

**Roll #** 20337

Legal Plan 5756 HW, Block 8, Lot P

Address Not Available

**Zoning** Parks & Recreation

**Area** 0.84 Hectares (90,417 Sq. Ft.)

**Current Use** Vacant / Treed

Neighbourhood Glenwood



Legal Plan 4158 K S, Block 10, Lot P

Address 455 – 72 Street

**Zoning** Parks & Recreation

**Area** 2.68 Hectares (288,473 Sq. Ft.)

**Current Use** Glenwood Park

Neighbourhood Glenwood





**Roll #** 20404

**Legal** Plan 782 2748, Block 10, Lot U6

**Address** Not Available

**Zoning** Parks & Recreation

**Area** 0.16 Hectares (17,348 Sq. Ft.)

**Current Use** Town Infrastructure

Neighbourhood Glenwood



**Roll #** 30375

Legal Plan 022 5388, Block 2, Lot 23 PUL

Address Not Available

**Zoning** Parks & Recreation

**Area** 0.022 Hectares (2,390 Sq. Ft.)

**Current Use** Public Utility Lot

**Neighbourhood** West Grove



**Roll #** 30383

Legal Plan 022 5388, Block 2, Lot 31 PUL

**Address** Not Available

**Zoning** Parks & Recreation

**Area** 0.046 Hectares (4,951 Sq. Ft.)

**Current Use** Public Utility Lot

**Neighbourhood** West Grove



Roll # 30388

Legal Plan 022 5388, Block 2, Lot 36 MR

Address Not Available

**Zoning** Parks & Recreation

**Area** 0.086 Hectares (9,257 Sq. Ft.)

**Current Use** Municipal Reserve

**Neighbourhood** West Grove



**Roll #** 30396

Legal Plan 022 5388, Block 3, Lot 16 PUL

Address Not Available

**Zoning** Parks & Recreation

**Area** 0.041 Hectares (4,424 Sq. Ft.)

**Current Use** Public Utility Lot

**Neighbourhood** West Grove



**Roll #** 30399

Legal Plan 022 5388, Block 3, Lot 19 PUL

Address Not Available

**Zoning** Parks & Recreation

**Area** 0.064 Hectares (6,868 Sq. Ft.)

**Current Use** Public Utility Lot

**Neighbourhood** West Grove



**Roll #** 30400

Legal Plan 022 5388, Block 3, Lot 20 PUL

Address Not Available

**Zoning** Parks & Recreation

**Area** 0.029 Hectares (3,165 Sq. Ft.)

**Current Use** Public Utility Lot

**Neighbourhood** West Grove



**Roll #** 30758

Legal Plan 022 6080, Block 5, Lot 14 PUL

Address Not Available

**Zoning** Parks & Recreation

**Area** 0.039 Hectares (4,220 Sq. Ft.)

**Current Use** Public Utility Lot

**Neighbourhood** West Grove



**Roll #** 30765

Legal Plan 022 6080, Block 5, Lot 21 PUL

**Address** Not Available

**Zoning** Parks & Recreation

**Area** 0.035 Hectares (3,746 Sq. Ft.)

**Current Use** Public Utility Lot

**Neighbourhood** West Grove



**Roll #** 9827

Legal Plan 992 6528, Block 1, Lot 8MR

Address Not Available

**Zoning** Parks & Recreation

**Area** 0.072 Hectares (7,729 Sq. Ft.)

**Current Use** Municipal Reserve

**Neighbourhood** West Grove



**Roll #** 9847

Legal Plan 992 6528, Block 2, Lot 13PUL

**Address** Not Available

**Zoning** Parks & Recreation

**Area** 0.032 Hectares (3,455 Sq. Ft.)

**Current Use** Public Utility R/W

**Neighbourhood** West Grove



**Roll #** 9854

Legal Plan 992 6528, Block 2, Lot 20MR

Address Not Available

**Zoning** Parks & Recreation

**Area** 0.39 Hectares (42,130 Sq. Ft.)

**Current Use** Municipal Reserve

Neighbourhood West Grove/West Have



**Roll #** 9871

Legal Plan 022 4857, Block 4, Lot 9MR

Address Not Available

**Zoning** Parks & Recreation

**Area** 0.010 Hectares (1,124 Sq. Ft.)

**Current Use** Municipal Reserve

**Neighbourhood** West Grove

Scale: 1:2000

#### Total Parks & Recreation Lands – 171

#### PARKS & RECREATION - WEST GROVE



**Roll #** 30775

Legal Plan 022 6080, Block 5, Lot 31 MR

Address Not Available

**Zoning** Parks & Recreation

**Area** 0.013 Hectares (1,367 Sq. Ft.)

**Current Use** Municipal Reserve

**Neighbourhood** West Grove



**Roll #** 30776

Legal Plan 022 6080, Block 5, Lot 5 MR

Address Not Available

**Zoning** Parks & Recreation

**Area** 0.013 Hectares (1,365 Sq. Ft.)

**Current Use** Municipal Reverse

**Neighbourhood** West Grove



**Roll #** 9825

Legal Plan 992 6528, Block 1, Lot 6PUL

Address Not Available

**Zoning** Parks & Recreation

**Area** 0.055 Hectares (5,909 Sq. Ft.)

**Current Use** Public Utility R/W

**Neighbourhood** West Grove



**Roll #** 9826

Legal Plan 992 6528, Block 1, Lot 7MR

Address Not Available

**Zoning** Parks & Recreation

**Area** 0.22 Hectares (23,584 Sq. Ft.)

**Current Use** Municipal Reserve

**Neighbourhood** West Grove/West Have



**Roll #** 9881

Legal Plan 022 4857, Block 4, Lot 9MR

Address Not Available

**Zoning** Parks & Recreation

**Area** 0.0081 Hectares (876 Sq. Ft.)

**Current Use** Municipal Reserve

**Neighbourhood** West Grove



**Roll #** 9818

Legal Plan 062 1210, Block 3, Lot 25PUL

**Address** Not Available

**Zoning** Parks & Recreation

**Area** 0.01 Hectares (1,122 Sq. Ft.)

**Current Use** Public Utility Lot

**Neighbourhood** West Grove



**Roll #** 9899

Legal Plan 992 6528, Block 4, Lot 9 PUL

Address Not Available

**Zoning** Parks & Recreation

**Area** 0.183 Hectares (19,698 Sq. Ft.)

**Current Use** Public Utility R/W

**Neighbourhood** West Grove



**Roll #** 9886

Legal Plan 022 4857, Block 4, Lot 17PUL

**Address** Not Available

**Zoning** Parks & Recreation

**Area** 0.015 Hectares (1,572 Sq. Ft.)

**Current Use** Public Utility Lot

**Neighbourhood** West Grove

Total Parks & Recreation Lands – 171



**Roll #** 30356

Legal Plan 022 5388, Block, 1 Lot 21 PUL

Address Not Available

**Zoning** Parks & Recreation

**Area** 0.21 Hectares (22,174 Sq. Ft.)

**Current Use** Public Utility Lot

**Neighbourhood** West Grove



**Roll #** 9686

Legal Plan 812 1050, Block 4, Lot 26MR

Address Not Available

**Zoning** Parks & Recreation

**Area** 0.036 Hectares (3,920 Sq. Ft.)

**Current Use** Municipal Reserve

Neighbourhood West Haven



**Roll #** 9710

Legal Plan 812 1050, Block 5, Lot 21MR

Address Not Available

**Zoning** Parks & Recreation

**Area** 0.033 Hectares (3,600 Sq. Ft.)

**Current Use** Municipal Reserve

**Neighbourhood** West Haven



**Roll #** 9711

Legal Plan 812 1050, Block 5, Lot 22PUL

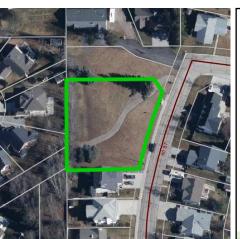
Address Not Available

**Zoning** Parks & Recreation

**Area** 0.065 Hectares (6,970 Sq. Ft.)

**Current Use** Public Utility Lot

Neighbourhood West Haven



**Roll #** 9763

**Legal** Plan 812 1050, Block 7, Lot 26

Address VV – 60 Street

**Zoning** Parks & Recreation

**Area** 0.23 Hectares (25,227 Sq. Ft.)

**Current Use** Walkway

**Neighbourhood** West Haven

Scale: 1:2000



Roll# 9650

Plan 812 1050, Block 1, Lot 28 Legal

Address 5901 – 10 Avenue

Parks & Recreation Zoning

0.064 Hectares (6,888 Sq. Ft.) Area

**Current Use** Skating Rink

Neighbourhood West Haven



Scale: 1:3000

Roll# 9502

Plan 772 2450, Block 1, Lot 2R Legal

Not Available **Address** 

Zoning Parks & Recreation

0.55 Hectares (59,202 Sq. Ft.) Area

**Current Use** Town Infrastructure

**Neighbourhood** West Haven



Roll# 9651

Legal Plan 812 1050, Block 1, Lot 29

Address 5905 – 10 Avenue

Parks & Recreation Zoning

0.061 Hectares (6,600 Sq. Ft.) Area

**Current Use** Park space West of Rink

**Neighbourhood** West Haven



Roll# 30291

Legal Plan 812, Block 1050, Lot OT

Address VV – 12 Avenue

Parks & Recreation Zoning

0.089 Hectares (9,580 Sq. Ft.) Area

**Current Use** Walkway

**Neighbourhood** West Haven

#### PARKS & RECREATION - NEW TIFFIN



**Roll #** 9152

**Legal** Plan 772 0071, Block 14, Lot 32

Address VV – 18 Avenue

**Zoning** Parks & Recreation

**Area** 0.17 Hectares (17,748 Sq. Ft.)

**Current Use** Park

**Neighbourhood** New Tiffin



**Roll #** 9153

**Legal** Plan 772 0071, Block 14, Lot 33-U

**Address** Not Available

**Zoning** Parks & Recreation

**Area** 0.016 Hectares (1,763 Sq. Ft.)

**Current Use** Town Infrastructure

**Neighbourhood** New Tiffin



**Roll #** 9349

**Legal** Plan 942 1843, Block 19, Lot 69A

Address 5310 – 18 Avenue

**Zoning** Parks & Recreation

**Area** 0.11 Hectares (11,615 Sq. Ft.)

**Current Use** Playground

Neighbourhood New Tiffin



**Roll #** 9367

**Legal** Plan 772 0071, Block 19, Lot 87 U

Address Not Available

**Zoning** Parks & Recreation

**Area** 0.023 Hectares (2,466 Sq. Ft.)

**Current Use** Encroachment

**Neighbourhood** New Tiffin

## PARKS & RECREATION - NEW TIFFIN



**Roll #** 9378

**Legal** Plan 012 4511, Block 19, Lot 95

PUL

Address Not Available

**Zoning** Parks & Recreation

**Area** 0.60 Hectares (64,584 Sq. Ft.)

**Current Use** Public Utility Lot

**Neighbourhood** New Tiffin



**Roll #** 9372

**Legal** Plan 772 0071, Block 19, Lot 92 R

**Address** Not Available

**Zoning** Parks & Recreation

**Area** 0.51 Hectares (54,450 Sq. Ft.)

**Current Use** Walkway / Creek Runs Through

**Neighbourhood** New Tiffin

## PARKS & RECREATION - OLD TIFFIN



9296 Roll#

Plan 772 0071, Block 19, Lot 16 Legal

Address VV – 55 Street

Parks & Recreation Zoning

0.067 Hectares (7,200 Sq. Ft.) Area

**Current Use** Dog Park

**Neighbourhood** Old Tiffin



Roll# 9373

Plan 772 0071, Block 19, Lot 93 R Legal

Not Available **Address** 

Parks & Recreation Zoning

0.80 Hectares (86,111 Sq. Ft.) Area



Roll# 9297

Plan 772 0071, Block 19, Lot 17 Legal

Address VV – 55 Street

Parks & Recreation Zoning

0.067 Hectares (7,200 Sq. Ft.) Area

**Current Use** Dog Park

Neighbourhood Old Tiffin

All images - scale: 1:1000 60

**Current Use** Trail

**Neighbourhood** Old Tiffin/New Tiffin

#### Total Parks & Recreation Lands – 171

## PARKS & RECREATION - GRAND TRUNK I & II



**Roll #** 581

Legal Plan 1494 AC, Block 18, Lot 1-2

19-20

Address Not Available

**Zoning** Parks & Recreation

**Area** 0.26 Hectares (28,000 Sq. Ft.)

**Current Use** Creek Runs Through

Neighbourhood Grand Truck I



**Roll #** 3139

Legal Plan 1299 K S, Block E, Lot P

Address Not Available

**Zoning** Parks & Recreation

**Area** 0.11 Hectares (11,761 Sq. Ft.)

Current Use Vacant / Leased Land

**Neighbourhood** Grand Trunk II



**Roll #** 441

Legal Plan 1494 A C, Block 12, Lot 1-2

Address VV – 48 Street

**Zoning** Parks & Recreation

**Area** 0.065 Hectares (7,000 Sq. Ft.)

**Current Use** Creek Runs Through

Neighbourhood Grand Trunk I



**Roll #** 30858

**Legal** Plan 082 8519, Block D, Lot 4MR

**Address** VV – 4 Avenue

**Zoning** Parks & Recreation

**Area** 0.093 Hectares (10,010 Sq. Ft.)

**Current Use** Municipal Reserve

Neighbourhood Grand Trunk II

# PARKS & RECREATION - GRAND TRUNK I & II

Total Parks & Recreation Lands – 171



**Roll #** 479

**Legal** Plan 1494 A C, Block 12, Lot 39-40

**Address** Not Available

**Zoning** Parks & Recreation

**Area** 0.065 Hectares (7,000 Sq. Ft.)

**Current Use** Creek Runs Through

**Neighbourhood** Grand Trunk I



**Roll #** 121

Legal Plan 1494 A C, Block 4A, Lot W 50'

**Address** Not available

**Zoning** Parks & Recreation

**Area** 0.142 Hectares (15,247 Sq. Ft.)

**Current Use** Creek Runs Through

Neighbourhood Grand Truck I

## PARKS & RECREATION - WILLIAM WILSON PLACE

Total Parks & Recreation Lands – 171



**Roll #** 5174

**Legal** Plan 882 0067, Block 150, Lot 4A

Address Not Available

**Zoning** Parks & Recreation

**Area** 0.065 Hectares (6,994 Sq. Ft.)

Current Use Vacant / Treed / Undeveloped

Neighbourhood William Wilson Place



**Roll #** 4925

Legal Plan 4517 M C, Block 5, Lot 5-6

Address VV – 43 Street

**Zoning** Parks & Recreation

**Area** 0.16 Hectares (16,909 Sq. Ft.)

Current Use Vacant / Treed/ Undeveloped

Neighbourhood William Wilson Place



**Roll #** 4943

Legal Plan 4517 M C, Block 7, Lot 3-U

Address VV – 8 Avenue

**Zoning** Parks & Recreation

**Area** 0.022 Hectares (2,397 Sq. Ft.)

**Current Use** Alley / Encroachment

Neighbourhood William Wilson Place



**Roll #** 5091

Legal Plan 4517 M C

Address Not Available

**Zoning** Parks & Recreation

**Area** 5.03 Hectares (541,425 Sq. Ft.)

Current Use Park Area

Neighbourhood William Wilson Place

Scale: 1:7000

# PARKS & RECREATION - WILLIAM WILSON PLACE

Total Parks & Recreation Lands – 171



**Roll #** 5179

**Legal** Plan 982 0067, Block 151, Lot 6

Address VV – 42 Street

**Zoning** Parks & Recreation

**Area** 0.013 Hectares (1,384 Sq. Ft.)

Current Use Vacant / Treed/ Undeveloped

**Neighbourhood** William Wilson Place



**Roll #** 5182

**Legal** Plan 992 3600, Block 151, Lot 8

**Address** Not Available

**Zoning** Parks & Recreation

**Area** 0.039 Hectares (4,225 Sq. Ft.)

Current Use Vacant / Treed/ Undeveloped

**Neighbourhood** William Wilson Place

#### PARKS & RECREATION - JUBILEE



**Roll #** 6061

Legal Plan 842 2435, Lot OT

Address 1213 – Edson Drive

**Zoning** Parks & Recreation

**Area** 0.053 Hectares (5,660 Sq. Ft.)

**Current Use** Pump site

**Neighbourhood** Jubilee



**Roll #** 9388

**Legal** Plan 772 0071, Block 83, Lot 21 U

Address Not Available

**Zoning** Parks & Recreation

**Area** 0.026 Hectares (2,802 Sq. Ft.)

Current Use Vacant

**Neighbourhood** Jubilee



**Roll #** 9402

**Legal** Plan 772 0071, Block 83, Lot 34 R

Address 4930 – 17 Avenue

**Zoning** Parks & Recreation

**Area** 0.58 Hectares (62,431 Sq. Ft.)

Current Use Well 23

**Neighbourhood** Jubilee



**Roll #** 9815

Legal Plan 992 0960, Block 83, Lot

39PUL

Address VV – Edson Drive

**Zoning** Parks & Recreation

**Area** 0.33 Hectares (35,187 Sq. Ft.)

**Current Use** Public Utility Lot

**Neighbourhood** Jubilee

Scale: 1:5000

#### PARKS & RECREATION - PELICAN



**Roll #** 8012

**Legal** NE-23-53-17-5

Address 2532 – Aspen Drive

**Zoning** Parks & Recreation

**Area** 62.78 Hectares (6,757,583 Sq. Ft.)

**Current Use** Vacant / Ball Diamonds

**Neighbourhood** Pelican (partially)



**Roll #** 8118

Legal Plan 832 2150, Block 1, Lot 18 MR

Address Not Available

**Zoning** Parks & Recreation

**Area** 0.99 Hectares (106,563 Sq. Ft.)

**Current Use** Municipal Reserve

**Neighbourhood** Pelican (mostly)



**Roll #** 8165

Legal Plan 832 2150, Block 7, Lot 18 UL

Address Not Available

**Zoning** Parks & Recreation

**Area** 0.13 Hectares (13,830 Sq. Ft.)

**Current Use** Town Infrastructure

**Neighbourhood** Pelican



**Roll #** 8168

Legal Plan 832 2150, Block 7, Lot 21 MR

Address Not Available

**Zoning** Parks & Recreation

**Area** 0.27 Hectares (28,752 Sq. Ft.)

**Current Use** Municipal Reserve

**Neighbourhood** Pelican

Scale: 1:1000

# PARKS & RECREATION - SKYVIEW / GRAND PRAIRIE TRAIL AREA

Total Town Owned Lands – 367

Total Parks & Recreation Lands – 171



**Roll #** 30838

Legal Plan 042 5543, Block 2, Lot 25 PUL

Address VV – 17 Avenue

**Zoning** Parks & Recreation

**Area** 0.0069 Hectares (745 Sq. Ft.)

**Current Use** Public Utility Lot

**Neighbourhood** Skyview/Grand Prairie Trail

Area



Roll # 30830

Legal Plan 042 5543, Block 2, Lot 17 PUL

Address VV – 62 Street

**Zoning** Parks & Recreation

**Area** 0.004 Hectares (419.80 Sq. Ft.)

**Current Use** Public Utility Lot

**Neighbourhood** Skyview/Grand Prairie Trail

Area



Roll # 30828

Legal Plan 042 5543, Block 2, Lot 15 PUL

Address VV – 62 Street

**Zoning** Parks & Recreation

**Area** 0.0022 Hectares (234 Sq. Ft.)

**Current Use** Public Utility Lot

**Neighbourhood** Skyview/Grand Prairie Trail

Area



**Roll #** 30924

**Legal** Plan 162 3329, Block 1, Lot 13MR

Address Not Available

**Zoning** Parks & Recreation

**Area** 0.041 Hectares (4,413 Sq. Ft.)

**Current Use** Municipal Reserve

**Neighbourhood** Skyview/Grand Prairie Trail

Area

# PARKS & RECREATION - LOMOTHE HEIGHTS



**Roll #** 9003

Legal Plan 982 3186, Block 1, Lot 23MR

Address Not Available

**Zoning** Parks & Recreation

**Area** 0.062 Hectares (6,709 Sq. Ft.)

**Current Use** Municipal Reserve

**Neighbourhood** Lomothe Heights



**Roll #** 5106

**Legal** Plan 062 0913, Block 1, Lot 7A

Address VV – 41 Street

**Zoning** Parks & Recreation

**Area** 0.12 Hectares (12,594 Sq. Ft.)

**Current Use** Town Infrastructure

**Neighbourhood** Lomothe Heights

# PARKS & RECREATION - BENCH CREEK ESTATES

Total Parks & Recreation Lands – 171



**Roll #** 40546

**Legal** Plan 002 1458, Block 12, Lot ER

Address Not Available

**Zoning** Parks & Recreation

**Area** 5.27 Hectares (567,258 Sq. Ft.)

**Current Use** Environment Reserve

**Neighbourhood** Bench Creek Estates

Scale: 1:7000

#### Total Parks & Recreation Lands – 171

#### PARKS & RECREATION



**Roll #** 16024

Legal Plan 172 0398, Block 1, Lot 3MR

**Address** Not available

**Zoning** Parks & Recreation

**Area** 0.15 Hectares (15,682 Sq. Ft.)

**Current Use** Municipal Reserve

Neighbourhood Along the Golf Course Rd.



**Roll #** 16026

Legal Plan 172 0398, Block 1, Lot 4PUL

Address Not Available

**Zoning** Parks & Recreation

**Area** 4.65 Hectares (500,504 Sq. Ft.)

**Current Use** Public Utility Lot

Neighbourhood Below CN Rail

Scale: 1:10,000



**Roll #** 16028

Legal Plan 172 0398, Block 1, Lot 5PUL

**Address** Not available

**Zoning** Parks & Recreation

**Area** 0.74 Hectares (80,150 Sq. Ft.)

**Current Use** Public Utility Lot

**Neighbourhood** Along 54 St. S and CN Rail



**Roll #** 8000

Legal Plan 142 2011, Block 5, Lot

110MR

Address Not Available

**Zoning** Parks & Recreation

**Area** 1.68 Hectares (180,834 Sq. Ft.)

**Current Use** Municipal Reserve

Neighbourhood SW of Hillendale

Scale: 1:5000 Scale: 1:5000

#### PARKS & RECREATION



**Roll #** 30689

**Legal** SW-23-53-17-5

Address Not Available

**Zoning** Parks & Recreation

**Area** 0.80 Hectares (86,111 Sq. Ft.)

**Current Use** Creek Runs Through

**Neighbourhood** North of the Golf Course



**Roll #** 30749

Legal Plan 002 3623, Block 1, Lot 2ER

**Address** Not Available

**Zoning** Parks & Recreation

**Area** 4.06 Hectares (437,015 Sq. Ft.)

**Current Use** Environmental Reserve

**Neighbourhood** South of the Water treatment

plant



Roll # 30520

Legal Plan 012 2165, Block 1, Lot 10 PUL

Address Not Available

**Zoning** Parks & Recreation

**Area** 0.82 Hectares (88,264 Sq. Ft.)

**Current Use** Public Utility Lot

Neighbourhood Intersection of RGE Rd. 180

and Glenwood Dr.

Scale: 1:7000



**Roll #** 30646

Legal Plan 042 1279, Block 2, Lot 6 MR

Address VV – 62 Street

**Zoning** Parks & Recreation

**Area** 0.20 Hectares (21,528 Sq. Ft.)

**Current Use** Municipal Reserve

**Neighbourhood** North of Poplar Place

#### Total Parks & Recreation Lands – 171

#### PARKS & RECREATION



**Roll #** 30934

Legal Plan 162 3259, Block 1, Lot 3MR

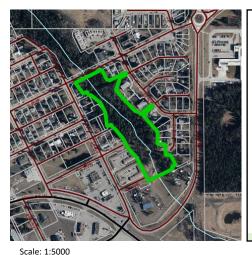
Address Not Available

**Zoning** Parks & Recreation

**Area** 0.131 Hectares (14,101 Sq. Ft.)

**Current Use** Municipal Reserve

**Neighbourhood** South of Glenwood Dr.



**Roll #** 5109

Legal Plan 4200 M C

**Address** Not Available

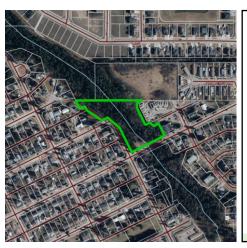
**Zoning** Parks & Recreation

**Area** 2.73 Hectares (293,855 Sq. Ft.)

**Current Use** Creek Runs Through

**Neighbourhood** Between Lomothe Heights

and William Wilson Place



**Roll #** 5110

Legal Plan 4200 M C

Address Not Available

**Zoning** Parks & Recreation

**Area** 1.41 Hectares (151,771 Sq. Ft.)

**Current Use** Creek Runs Through

**Neighbourhood** Between Lomothe Heights

and William Wilson Place

Scale: 1:3000



**Roll #** 4835

Legal Plan 8371 A A, Block 11, Lot 15

**Address** Not Available

**Zoning** Parks & Recreation

**Area** 0.037 Hectares (4,022 Sq. Ft.)

Current Use Vacant / Treed

Neighbourhood East of Jubilee

#### Total Parks & Recreation Lands – 171

### PARKS & RECREATION



**Roll #** 30840

Legal Plan 052 5559, Block 6, Lot 2 MR

Address Not Available

**Zoning** Parks & Recreation

**Area** 1.28 Hectares (137,778 Sq. Ft.)

**Current Use** Municipal Reserve

Neighbourhood Between Old Tiffin and

Wilshire



**Roll #** 9050

Legal Plan 772 0071, Block 11, Lot 1R

**Address** Not Available

**Zoning** Parks & Recreation

**Area** 0.18 Hectares (19,375 Sq. Ft.)

**Current Use** Creek Runs Through

**Neighbourhood** East of New Tiffin



**Roll #** 9374

**Legal** Plan 772 0071, Block 19, Lot 94 U

Address Not Available

**Zoning** Parks & Recreation

**Area** 0.064 Hectares (6,889 Sq. Ft.)

**Current Use** Creek Runs Through

**Neighbourhood** North of New Tiffin



**Roll #** 9375

Legal Plan 772 0071, Block 19, Lot A

Address Not Available

**Zoning** Parks & Recreation

**Area** 0.22 Hectares (23,958 Sq. Ft.)

**Current Use** Creek Runs Through

**Neighbourhood** North of New Tiffin

#### Total Parks & Recreation Lands – 171

### PARKS & RECREATION



Scale: 1:1000

Roll # 16022

Legal Plan 172 0398, Block 1, Lot 2MR

**Address** Not available

**Zoning** Parks & Recreation

**Area** 0.077 Hectares (8,276 Sq. Ft.)

**Current Use** Municipal Reserve

Neighbourhood NW of the Golf Course Road



**Roll #** 4655

Legal Plan 4434 N Y, Lot R4

Address Not Available

**Zoning** Parks & Recreation

**Area** 3.79 Hectares (407,952 Sq. Ft.)

**Current Use** Creek Runs Through

**Neighbourhood** West of Parkland High

School



**Roll #** 6229

Legal Plan 102 1800, Block 1, Lot 4 PUL

Address VV – 17 Avenue

**Zoning** Parks & Recreation

**Area** 0.84 Hectares (90,417 Sq. Ft.)

**Current Use** Public Utility Lot

**Neighbourhood** North of Poplar Place



**Roll #** 4801

Legal Plan 8371 A A, Block Y

Address 1205 – 46 Street

**Zoning** Parks & Recreation

**Area** 11.63 Hectares (1,251,843 Sq. Ft.)

Current Use Soccer Field

**Neighbourhood** East of Parkland High School

#### Total Parks & Recreation Lands – 171

### PARKS & RECREATION



**Roll #** 2300

Legal Plan 762 1983, Block C

**Address** Not Available

**Zoning** Parks & Recreation

**Area** 1.60 Hectares (172,223 Sq. Ft.)

Current Use Vacant / Treed / Undeveloped

**Neighbourhood** North of Spike Island



**Roll #** 20122

Legal Plan 012 4430, Block 3, Lot 2ER

**Address** Not Available

**Zoning** Parks & Recreation

**Area** 2.25 Hectares (242,188 Sq. Ft.)

**Current Use** Environmental Reserve

Neighbourhood NE of Landfill



Roll # 30936

Legal Plan 162 3259, Block 1, Lot 4MR

Address Not Available

**Zoning** Parks & Recreation

**Area** 0.065 Hectares (6,996.54 Sq. Ft.)

**Current Use** Municipal Reserve

**Neighbourhood** West of the Airport Runway



Scale: 1:7000

**Roll #** 7002

Legal Plan 962 2722, Block A, Lot 1

Address Not Available

**Zoning** Parks & Recreation

**Area** 5.37 Hectares (57,8022 Sq. Ft.)

**Current Use** Creek Runs Through

**Neighbourhood** North of New Tiffin

# COMMERCIAL DISTRICTS

Total Commercial Lots – 12

Surplus Lots – 02

"is a land use district intended to provide for the following land uses: retail commercial, service commercial, highway commercial, neighborhood commercial, and business/industrial commercial"

## COMMERCIAL - HEATHERWOOD

Total Commercial Lands – 12



**Roll #** 881

Legal Plan 1494 A C, Block 33, Lots 1-4

**Address** 612 & 616 – 50 Street

**Zoning** Retail Commercial (C-1)

**Area** 0.24 Hectares (26,000 Sq. Ft.)

**Current Use** Medical Clinic

**Neighbourhood** Heatherwood



**Roll #** 762

**Legal** Plan 1494 A C, Block 27, Lot 2 & 3

PT

Address 506 – 50 Street

**Zoning** Retail Commercial (C-1)

**Area** 0.05 Hectares (5200 Sq. Ft.)

**Current Use** Public Parking Lot

**Neighbourhood** Heatherwood (Main Street)

## COMMERCIAL - SPIKE ISLAND

Total Commercial Lands – 12



**Roll #** 3380

Legal Plan 461 A J, Block 159, Lot 10

**Address** not available

**Zoning** Service Commercial (C-2)

**Area** 0.07 Hectares (7000 Sq. Ft.)

**Current Use** Vacant Land

**Neighbourhood** Spike Island



**Roll #** 6060

Legal Plan 4040 TR, Lot OT

Address 5997 – 1A Avenue

**Zoning** Service Commercial (C-2)

**Area** 0.045 Hectares (4844 Sq. Ft.)

**Current Use** Well site?

Neighbourhood Spike Island





**Roll #** 3370

Legal Plan 461 A J, Lot OT

**Address** not available

**Zoning** Commercial

**Area** 0.086 Hectares (9,241 Sq. Ft.)

**Current Use** Vacant / Treed

Neighbourhood Spike Island

### Total Commercial Lands – 12

COMMERCIAL - GRAND TRUNK II



Roll # 3127

Legal Plan 2822 KS, Lot OT

**Address** not available

**Zoning** Highway Commercial (C-3)

**Area** 0.009 Hectares (1000 Sq. Ft.)

**Current Use** Vacant

Neighbourhood Grand Trunk II



**Roll #** 3146

**Legal** Plan 1299 KS, Block D, Lot OT

**Address** not available

**Zoning** Highway Commercial (C-3)

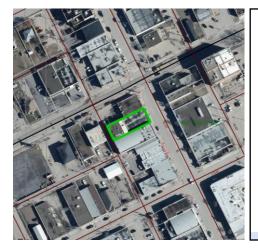
**Area** 0.10 Hectares (11,108 Sq. Ft.)

**Current Use** Vacant / Road Closure

**Neighbourhood** Grand Trunk II

# COMMERCIAL - GRAND TRUNK I

Total Commercial Lands – 12



**Roll #** 525

Legal Plan 1494 A C, Block 15, Lot 5

Address 320 – 50 Street

**Zoning** Retail Commercial (C-1)

**Area** 0.06 Hectares (6500 Sq. Ft.)

**Current Use** Retail

**Neighbourhood** Grand Trunk I (Main Street)



**Roll #** 12157

Legal Plan 062 2166, Block 5, Lot 2

Address 4006 – 18 Avenue

**Zoning** Neighbourhood Commercial (C-4)


**Area** 0.16 Hectares (17,112 Sq. Ft.)

**Current Use** Vacant

**Neighbourhood** Hillendale

Surplus Land

#### Total Commercial Lands – 12



COMMERCIAL

**Roll #** 6015

Legal Plan 1118 CL, Lot Lease 836

Address 213 – 54 Street

**Zoning** Heavy Industrial (M-2)

**Area** 0.214 Hectares (23,000 Sq. Ft.)

**Current Use** CNR Lease

Neighbourhood South of CN Rail and along 54

St. South



**Roll #** 30725

**Legal** Plan 802 2249, Block 1, Lot 6

Address 3240 – 1 Avenue

**Zoning** Light Industrial (Serviced) (M-1A)

**Area** 1.68 Hectares (180,781 Sq. Ft.)

Current Use Town Shop & Yard

**Neighbourhood** Public Works Building



**Roll #** 20348

Legal Plan 952 4985, Block 1, Lot 1

Address 108 – 63 Street

**Zoning** Heavy Industrial (M-2)

**Area** 1.9 Hectares (206,482 Sq. Ft.)

**Current Use** Vacant

**Neighbourhood** South of the Cemetery

1:3000

### COMMUNITY SERVICES

Total Community Services Lots – 16

"is generally intended to establish an area for the development of publicly or privately owned institutions or community services, such as, a place of worship, schools, nursing homes, hospitals and/or a cemetery"

## COMMUNITY SERVICES - HEATHERWOOD



**Roll #** 1057

**Legal** Plan 002 0421, Block 47A, Lot 6

Address VV Avenue 49 Street

**Zoning** Community Services (CS)

**Area** 0.045 Hectares (4813 Sq. Ft.)

**Current Use** Parking Lot

**Neighbourhood** Heatherwood



**Roll #** 1182

Legal Plan 3364 AC, Block 48, Lot 2

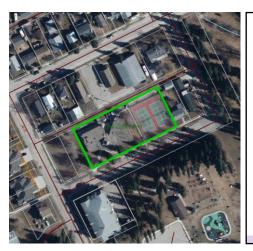
Address VV – 8 Avenue

**Zoning** Community Services

**Area** 0.065 Hectares (7000 Sq. Ft.)

Current Use Vacant Land

Neighbourhood Heatherwood



**Roll #** 1183

Legal Plan 3364 AC, Block 48, Lots 3-8

**Address** 4726 & VV – 8 Avenue

**Zoning** Community Services

**Area** 0.39 Hectares (42,000 Sq. Ft.)

**Current Use** Library & Tennis Courts

**Neighbourhood** Heatherwood



**Roll #** 825

Legal Plan 1494 AC, Lot OT

**Address** not available

**Zoning** Community Services

**Area** 0.18 Hectares (19,698 Sq. Ft.)

84

**Current Use** Road Right-of-Way

Neighbourhood Heatherwood

## COMMUNITY SERVICES - HEATHERWOOD



**Roll #** 817

Legal Plan 1494 AC, Block 29, Lots17-20

Address 4835 – 6 Avenue

**Zoning** Community Services

**Area** 0.26 Hectares (28,000 Sq. Ft.)

**Current Use** Firehall

Neighbourhood Heatherwood



**Roll #** 20375

**Legal** Plan 132 1629, Block 42A, Lot 21

Address 4720 – 7 Avenue

**Zoning** Community Services

**Area** 2.5 Hectares (274,438 Sq. Ft.)

**Current Use** Kinsmen Park

**Neighbourhood** Heatherwood

# COMMUNITY SERVICES - GRIFFITHS PARK



**Roll #** 2182

**Legal** Plan 4466 NY, Block A, Lot LEASE

Address 831 – 56 Street

**Zoning** Community Services

**Area** 2 Hectares (217,646 Sq. Ft.)

**Current Use** School Building

**Neighbourhood** Griffiths Park



**Roll #** 2601

Legal Plan 912 0175, Block K, Lot 1

**Address** not available

**Zoning** Community Services

**Area** 0.74 Hectares (79,282 Sq. Ft.)

**Current Use** Bike Park

**Neighbourhood** Griffiths Park

### COMMUNITY SERVICES



**Roll #** 30740

Legal Plan 3731 MC, Lot OT

Address 309 – 25 Street

**Zoning** Community Services

**Area** 51 Hectares (5,440,401 Sq. Ft.)

**Current Use** Sewage Lagoon

**Neighbourhood** Water Treatment Plant



**Roll #** 4653

Legal Plan 902 1727, Lot H

Address not available

**Zoning** Community Services

**Area** 3.6 Hectares (384,272 Sq. Ft.)

**Current Use** Park Trail

**Neighbourhood** North of Parkland High School



Roll # 4654

Legal Plan 902 1727, Lot I

**Address** not available

**Zoning** Community Services

**Area** 1.2 Hectares (131,121 Sq. Ft.)

**Current Use** Treed Land

Neighbourhood North of Parkland High School



**Roll #** 6009

Legal Plan 1118 CL, Lot OT

Address 212 – 54 Street South

**Zoning** Community Services

**Area** 4.5 Hectares (484,404 Sq. Ft.)

Current Use Dog Park & Well #12

**Neighbourhood** Below CN Rail and along 54 St.

South

## COMMUNITY SERVICES - GRAND TRUNK I

Total Community Services Lands – 16



**Roll #** 6330

Legal Plan 142 4704, Block 1, Lot19B

Address 5237 – 1 Avenue

**Zoning** Community Services

**Area** 0.8 Hectares (94,615 Sq. Ft.)

**Current Use** Recycling Depot / Shelters

Neighbourhood Grand Trunk I

## COMMUNITY SERVICES - PELICAN



**Roll #** 8117

**Legal** Plan 832 2150, Block 1, Lot 17

**Address** not available

**Zoning** Community Services

**Area** 1.7 Hectares (182,959 Sq. Ft.)

**Current Use** Vacant Land

**Neighbourhood** Pelican

# COMMUNITY SERVICES - GLENWOOD

Total Community Services Lands – 16



**Roll #** 20130

Legal Plan 5314 ZB, Lot EH

Address 302 – 63 Street

**Zoning** Community Services

**Area** 14 Hectares (1,494,161 Sq. Ft.)

**Current Use** Cemetery

**Neighbourhood** Glenwood

# COMMUNITY SERVICES - WILLIAM WILSON PLACE

Total Community Services Lands – 16



**Roll #** 1392

Legal Plan 3364 AC, Block 58,

Lots 12-14

Address 4511 – 5 Avenue

**Zoning** Community Services

**Area** 0.195 Hectares (21,000 Sq. Ft.)

Current Use Old RCMP Office

Neighbourhood William Wilson Place

## DIRECT CONTROL

Total Direct Control Lots – 17

Surplus Lots – 11

"allows for a land use and development to occur in area of special character or circumstances"

### DIRECT CONTROL - HEATHERWOOD



**Roll #** 904

Legal Plan 1494 AC, Block 34, Lot 4

Address 613 – 50 Street

**Zoning** Direct Control

**Area** 0.06 Hectares (6,500 Sq. Ft.)

**Current Use** Vacant Land

Neighbourhood Heatherwood



**Roll #** 919

Legal Plan 1494 AC, Block 34, Lot 19

Address VV – 6 Avenue

**Zoning** Direct Control

**Area** 0.065 Hectares (7000 Sq. Ft.)

**Current Use** Parking for Civic Building

**Neighbourhood** Heatherwood



**Roll #** 920

Legal Plan 1494 AC, Block 34, Lot 20

Address VV – 6 Avenue

**Zoning** Direct Control

**Area** 0.065 Hectares (7000 Sq. Ft.)

**Current Use** Parking for Civic Building

Neighbourhood Heatherwood



**Roll #** 901

Legal Plan 1494 AC, Block 34, Lot 1-Pt.3

Address 605 – 50 Street

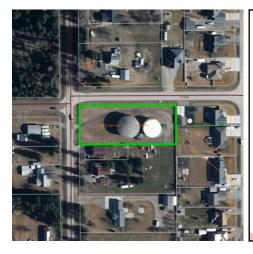
**Zoning** Direct Control

**Area** 0.177 Hectares (19,100 Sq. Ft.)

**Current Use** Civic Building

Neighbourhood Heatherwood

#### Total Direct Control Lands – 17



**Roll #** 30637

Legal .

DIRECT CONTROL - SKYVIEW

Address 1547 – 63 Street

**Zoning** Direct Control

**Area** 0.405 Hectares (43,560 Sq. Ft.)

Current Use GPT Reservoir

**Neighbourhood** Skyview



**Roll #** 30742

**Legal** Plan 962 3860, Block 1, Lot 23

Address VV – 22 Avenue

**Zoning** Direct Control

**Area** 0.014 Hectares (1516 Sq. Ft.)

Current Use Small piece of land

**Neighbourhood** Skyview

Surplus Land

# DIRECT CONTROL - PELICAN

Total Direct Control Lands – 17



**Roll #** 8007

**Legal** SE-23-53-17-05

**Address** not available

**Zoning** Direct Control

**Area** 0.102 Hectares (11,016 Sq. Ft.)

**Current Use** Vacant Land

**Neighbourhood** Pelican

# DIRECT CONTROL - HILLENDALE

Sr. No.	Roll #	Legal (Plan, Block, Lot)	Address	Zoning	Area (Square Feet)	Current Use	Neighbourhood
1	3590	122 4721 1 95	4202 18 AVENUE	DC	8,116	Vacant	HILLENDALE II
2	3591	122 4721 1 96	4206 18 AVENUE	DC	8,084	Vacant	HILLENDALE II
3	3592	122 4721 1 97	4210 18 AVENUE	DC	8,084	Vacant	HILLENDALE II
4	3593	122 4721 1 98	4304 18 AVENUE	DC	8,084	Vacant	HILLENDALE II
5	3594	122 4721 1 99	4308 18 AVENUE	DC	8,084	Vacant	HILLENDALE II
6	3599	122 4721 1 104	4328 18 AVENUE	DC	8,073	Vacant	HILLENDALE II
7	3600	122 4721 1 105	4332 18 AVENUE	DC	8,073	Vacant	HILLENDALE II
8	3601	122 4721 1 106	4336 18 AVENUE	DC	7,804	Vacant	HILLENDALE II
9	3602	122 4721 1 107	4340 18 AVENUE	DC	7,804	Vacant	HILLENDALE II
10	3603	122 4721 1 108	4344 18 AVENUE	DC	7,890	Vacant	HILLENDALE II

All Lands Listed Above Are Surplus

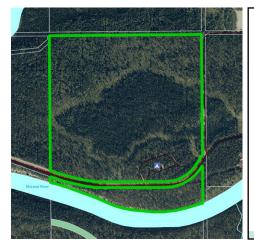
### TOWN OWNED LOTS IN YELLOWHEAD COUNTY

Total Town Owned Lots in Yellowhead County – 17

Town owned lots in the Yellowhead County are under the following Zoning:

- Natural District (ND) identifies lands under the management of the Province of Alberta as part of the Provincial Green Area (PGA) and to regulate development in accordance with applicable provincial and municipal land use plans and policies
- Rural District (RD) is land used to regulate development that is compatible with the continued operation of agricultural land uses

### TOWN OWNED LOTS IN YELLOWHEAD COUNTY



Roll# 174345 (County Number)

Legal NE-33-52-17-05

Address not available

Zoning Rural District (RD)

67.38 Hectares (166.51 Acres) Area

**Current Use** Vacant/Campground[REC#840007]

**Neighbourhood** Yellowhead County



Roll# 235344 (County Number)

Legal SE-29-53-17-05

**Address** not available

Zoning Rural District (RD)

4.33 Hectares (10.70 Acres) Area

Current Use Vacant [MLL#830124]

**Neighbourhood** Yellowhead County



Roll# 308001 (County Number)

SE-05-54-18-05 Legal

Address not available

Zoning Rural District (RD)

0.016 Hectares (00.04 Acres) Area

**Current Use** Vacant [LOC 040522]

**Neighbourhood** Yellowhead County

Roll# 308006 (County Number)

Legal NE-04-53-18-05

**Address** not available

Zoning Rural District (RD)

Area 0.016 Hectares (00.04 Acres)

**Current Use** Vacant [LOC 040523]

**Neighbourhood** Yellowhead County

Scale: 1:1000 Scale: 1:1000

#### Total Town Owned Lots in Yellowhead County – 17

### TOWN OWNED LOTS IN YELLOWHEAD COUNTY



Roll # 031272 (County Number)

**Legal** NE-09-53-17-05

Address not available

**Zoning** Rural District (RD)

**Area** 32.80 Hectares (81.07 Acres)

**Current Use** Vacant

**Neighbourhood** Yellowhead County



Roll # 031275 (County Number)

**Legal** NW-10-53-17-05

Address 17227 TWP RD 532

**Zoning** Rural District (RD)

**Area** 57 Hectares (141.70 Acres)

**Current Use** Vacant / Well Site [YCL 007]

**Neighbourhood** Yellowhead County



Roll # 184359 (County Number)

**Legal** SW-10-53-17-05

Address not available

**Zoning** Rural District (RD)

Area 64.34 Hectares (159 Acres)

**Current Use** Vacant

**Neighbourhood** Yellowhead County



Roll # 031367 (County Number)

**Legal** SW-28-53-17-05

Address not available

**Zoning** Rural District (RD)

Area 3.94 Hectares (9.74 Acres)

**Current Use** Vacant

**Neighbourhood** Yellowhead County

#### Total Town Owned Lots in Yellowhead County – 17

### TOWN OWNED LOTS IN YELLOWHEAD COUNTY



Roll # 308007 (County Number)

**Legal** SE-09-54-16-05

Address not available

**Zoning** Rural District (RD)

Area 0.012 Hectares (00.03 Acres)

**Current Use** Vacant [LOC 040524]

**Neighbourhood** Yellowhead County



Roll # 308009 (County Number)

**Legal** SW-04-54-17-05

Address not available

**Zoning** Rural District (RD)

**Area** 0.016 Hectares (00.04 Acres)

**Current Use** Vacant [LOC 040526]

**Neighbourhood** Yellowhead County



Roll # 308928 (County Number)

**Legal** NE-01-53-18-05

Address not available

**Zoning** Rural District (RD)

Area 0.008 Hectares (00.02 Acres)

**Current Use** Vacant [DML 100044]

**Neighbourhood** Yellowhead County

### TOWN OWNED LOTS IN YELLOWHEAD COUNTY



Roll# 031233 (County Number)

Legal NE-34-52-17-05

**Address** Not available

Zoning **Natural District** 

Area 34.36 Hectares (3,698,2450 Sq.

Ft.)

**Current Use** Trail System

**Neighbourhood** Yellowhead County





Roll# 031235 (County Number)

Legal NW-34-52-17-05

Address 17332 – TWP RD. 525A

**Zoning** Natural District

48.48 Hectares (5,218,496 Sq. Ft.) Area

**Current Use** Campgrounds

**Neighbourhood** Yellowhead County

Scale: 1:7000





Roll# 031234 (County Number)

Legal NW-34-52-17-05

Not available Address

Zoning **Natural District** 

2.43 Hectares (261,360. Sq. Ft.) Area

**Current Use** Trail System

**Neighbourhood** Yellowhead County



Roll# 031236 (County Number)

Legal SW-34-52-17-05

**Address** Not available

**Natural District** Zoning

0.024 Hectares (2,614 Sq. Ft.) Area

Current Use Vacant / Treed / Undeveloped

**Neighbourhood** Yellowhead County

### TOWN OWNED LOTS IN YELLOWHEAD COUNTY

Total Town Owned Lots in Yellowhead County – 17



Roll # 308008 (County Number)

**Legal** NW-13-54-18-05

Address Not available

**Zoning** Natural District

**Area** 0.020 Hectares (2,178 Sq. Ft.)

Current Use Vacant / Treed / Undeveloped

**Neighbourhood** Yellowhead County



Roll # 308010 (County Number)

**Legal** SE-22-54-18-05

**Address** Not available

**Zoning** Natural District

**Area** 0.016 Hectares (1,742 Sq. Ft.)

Current Use Vacant / Treed / Undeveloped

**Neighbourhood** Yellowhead County

## SURPLUS LANDS

Total Surplus Lots – 103

Residential (R-1B) – 89

Residential (R-4) – 01

Direct Control – 11

Commercial – 02

#### Total Surplus Lands – 103



SURPLUS LANDS

**Roll #** 3380

Legal Plan 461 A J, Block 159, Lot 10

**Address** not available

**Zoning** Service Commercial (C-2)

**Area** 0.07 Hectares (7000 Sq. Ft.)

**Current Use** Vacant Land

Neighbourhood Spikeisland



**Roll #** 12157

Legal Plan 062 2166, Block 5, Lot 2

Address 4006 – 18 Avenue

**Zoning** Neighbourhood Commercial (C-4)

**Area** 0.16 Hectares (17,112 Sq. Ft.)

**Current Use** Vacant

**Neighbourhood** Hillendale



**Roll #** 30742

**Legal** Plan 962 3860, Block 1, Lot 23

Address VV – 22 Avenue

**Zoning** Direct Control

**Area** 0.014 Hectares (1516 Sq. Ft.)

**Current Use** Small piece of land

Neighbourhood Skyview



**Roll #** 1749

Legal Plan 6384 AC, Block 76, Lot 9

**Address** not available

**Zoning** Single Family Residential (R-1B)

**Area** 0.057 Hectares (6140 Sq. Ft.)

Current Use Vacant / Encroached

Neighbourhood Jubilee

# SURPLUS LANDS - DIRECT CONTROL

Sr. No.	Roll #	Legal (Plan, Block, Lot)	Address	Zoning	Area (Square Feet)	Current Use	Neighbourhood
1	3590	122 4721 1 95	4202 18 AVENUE	DC	8,116	Vacant	HILLENDALE II
2	3591	122 4721 1 96	4206 18 AVENUE	DC	8,084	Vacant	HILLENDALE II
3	3592	122 4721 1 97	4210 18 AVENUE	DC	8,084	Vacant	HILLENDALE II
4	3593	122 4721 1 98	4304 18 AVENUE	DC	8,084	Vacant	HILLENDALE II
5	3594	122 4721 1 99	4308 18 AVENUE	DC	8,084	Vacant	HILLENDALE II
6	3599	122 4721 1 104	4328 18 AVENUE	DC	8,073	Vacant	HILLENDALE II
7	3600	122 4721 1 105	4332 18 AVENUE	DC	8,073	Vacant	HILLENDALE II
8	3601	122 4721 1 106	4336 18 AVENUE	DC	7,804	Vacant	HILLENDALE II
9	3602	122 4721 1 107	4340 18 AVENUE	DC	7,804	Vacant	HILLENDALE II
10	3603	122 4721 1 108	4344 18 AVENUE	DC	7,890	Vacant	HILLENDALE II

Sr. No.	Roll #	Legal (Plan, Block, Lot)	Address	Zoning	Area (Square Feet)	Current Use	Neighbourhood
1	3659	122 4721 6 109		High Density Multi Family Residential (R-4)	63,926	Vacant	HILLENDALE II
2	3608	122 4721 4 74	4311 17 AVENUE	Single Family Residential (R-1B)	9,255	Vacant	HILLENDALE PHASE II
3	3552	122 4721 5 2	4205 15 AVENUE	Single Family Residential (R-1B)	7,624	Vacant	HILLENDALE II
4	3553	122 4721 3 61	4206 15 AVENUE	Single Family Residential (R-1B)	10,070	Vacant	HILLENDALE II
5	3554	122 4721 5 3	4209 15 AVENUE	Single Family Residential (R-1B)	7,540	Vacant	HILLENDALE II
6	3555	122 4721 5 4	4213 15 AVENUE	Single Family Residential (R-1B)	7,801	Vacant	HILLENDALE II
7	3556	122 4721 5 5	4301 15 AVENUE	Single Family Residential (R-1B)	7,593	Vacant	HILLENDALE II
8	3557	122 4721 5 6	4305 15 AVENUE	Single Family Residential (R-1B)	10,115	Vacant	HILLENDALE II
9	3558	122 4721 5 7	4309 15 AVENUE	Single Family Residential (R-1B)	11,792	Vacant	HILLENDALE II
10	3559	122 4721 5 8	4313 15 AVENUE	Single Family Residential (R-1B)	8,837	Vacant	HILLENDALE II
11	3560	122 4721 5 9	4317 15 AVENUE	Single Family Residential (R-1B)	8,749	Vacant	HILLENDALE II
12	3561	122 4721 5 10	4321 15 AVENUE	Single Family Residential (R-1B)	8,660	Vacant	HILLENDALE II

Sr. No.	Roll #	Legal (Plan, Block, Lot)	Address	Zoning	Area (Square Feet)	Current Use	Neighbourhood
13	3562	122 4721 5 11	4325 15 AVENUE	Single Family Residential (R-1B)	8,572	Vacant	HILLENDALE II
14	3563	122 4721 5 12	4329 15 AVENUE	Single Family Residential (R-1B)	8,483	Vacant	HILLENDALE II
15	3564	122 4721 5 13	4333 15 AVENUE	Single Family Residential (R-1B)	8,395	Vacant	HILLENDALE II
16	3565	122 4721 5 14	4337 15 AVENUE	Single Family Residential (R-1B)	8,306	Vacant	HILLENDALE II
17	3566	122 4721 5 15	4341 15 AVENUE	Single Family Residential (R-1B)	9,429	Vacant	HILLENDALE II
18	3568	122 4721 4 88	4346 15 AVENUE	Single Family Residential (R-1B)	9,872	Vacant	HILLENDALE II
19	3569	122 4721 5 17	4349 15 AVENUE	Single Family Residential (R-1B)	8,396	Vacant	HILLENDALE II
20	3570	122 4721 5 18	4353 15 AVENUE	Single Family Residential (R-1B)	8,396	Vacant	HILLENDALE II
21	3571	122 4721 5 19	4357 15 AVENUE	Single Family Residential (R-1B)	8,396	Vacant	HILLENDALE II
22	3573	122 4721 5 21	4365 15 AVENUE	Single Family Residential (R-1B)	8,396	Vacant	HILLENDALE II
23	3574	122 4721 5 22	4369 15 AVENUE	Single Family Residential (R-1B)	8,396	Vacant	HILLENDALE II
24	3575	122 4721 5 23	4401 15 AVENUE	Single Family Residential (R-1B)	8,396	Vacant	HILLENDALE II

Sr. No.	Roll #	Legal (Plan, Block, Lot)	Address	Zoning	Area (Square Feet)	Current Use	Neighbourhood
25	3576	122 4721 5 24	4405 15 AVENUE	Single Family Residential (R-1B)	8,396	Vacant	HILLENDALE II
26	3577	122 4721 5 33	4408 15 AVENUE	Single Family Residential (R-1B)	7,768	Vacant	HILLENDALE II
27	3578	122 4721 5 25	4409 15 AVENUE	Single Family Residential (R-1B)	8,314	Vacant	HILLENDALE II
28	3579	122 4721 5 32	4412 15 AVENUE	Single Family Residential (R-1B)	9,232	Vacant	HILLENDALE II
29	3581	122 4721 5 31	4416 15 AVENUE	Single Family Residential (R-1B)	10,648	Vacant	HILLENDALE II
30	3582	122 4721 5 27	4417 15 AVENUE	Single Family Residential (R-1B)	10,005	Vacant	HILLENDALE II
21	3583	122 4721 5 30	4420 15 AVENUE	Single Family Residential (R-1B)	8,639	Vacant	HILLENDALE II
32	3584	122 4721 5 28	4421 15 AVENUE	Single Family Residential (R-1B)	8,747	Vacant	HILLENDALE II
33	3585	122 4721 5 29	4425 15 AVENUE	Single Family Residential (R-1B)	10,759	Vacant	HILLENDALE II
34	3586	122 4721 5 34	1606 44 STREET	Single Family Residential (R-1B)	8,533	Vacant	HILLENDALE II
35	3587	122 4721 5 35	1610 44 STREET	Single Family Residential (R-1B)	7,589	Vacant	HILLENDALE II
36	3588	122 4721 5 36	1702 44 STREET	Single Family Residential (R-1B)	8,259	Vacant	HILLENDALE II

Sr. No.	Roll #	Legal (Plan, Block, Lot)	Address	Zoning	Area (Square Feet)	Current Use	Neighbourhood
37	3589	122 4721 5 37	1706 44 STREET	Single Family Residential (R-1B)	8,607	Vacant	HILLENDALE II
38	3604	122 4721 2 48	4302 17 AVENUE	Single Family Residential (R-1B)	8,100	Vacant	HILLENDALE II
39	3605	122 4721 2 47	4306 17 AVENUE	Single Family Residential (R-1B)	8,436	Vacant	HILLENDALE II
40	3606	122 4721 4 73	4307 17 AVENUE	Single Family Residential (R-1B)	9,253	Vacant	HILLENDALE II
41	3607	122 4721 2 46	4310 17 AVENUE	Single Family Residential (R-1B)	6,452	Vacant	HILLENDALE II
42	3609	122 4721 2 45	4314 17 AVENUE	Single Family Residential (R-1B)	7,530	Vacant	HILLENDALE II
43	3610	122 4721 4 75	4315 17 AVENUE	Single Family Residential (R-1B)	9,269	Vacant	HILLENDALE II
44	3611	122 4721 2 44	4318 17 AVENUE	Single Family Residential (R-1B)	7,531	Vacant	HILLENDALE II
45	3612	122 4721 4 76	4319 17 AVENUE	Single Family Residential (R-1B)	9,287	Vacant	HILLENDALE II
46	3613	122 4721 2 43	4322 17 AVENUE	Single Family Residential (R-1B)	7,533	Vacant	HILLENDALE II
47	3614	122 4721 4 77	4323 17 AVENUE	Single Family Residential (R-1B)	9,301	Vacant	HILLENDALE II
48	3615	122 4721 2 42	4326 17 AVENUE	Single Family Residential (R-1B)	7,427	Vacant	HILLENDALE II

Sr. No.	Roll #	Legal (Plan, Block, Lot)	Address	Zoning	Area (Square Feet)	Current Use	Neighbourhood
49	3616	122 4721 4 78	4327 17 AVENUE	Single Family Residential (R-1B)	9,316	Vacant	HILLENDALE II
50	3617	122 4721 2 41	4330 17 AVENUE	Single Family Residential (R-1B)	7,536	Vacant	HILLENDALE II
51	3618	122 4721 4 79	4331 17 AVENUE	Single Family Residential (R-1B)	9,330	Vacant	HILLENDALE II
52	3619	122 4721 2 40	4334 17 AVENUE	Single Family Residential (R-1B)	7,623	Vacant	HILLENDALE II
53	3620	122 4721 4 80	4335 17 AVENUE	Single Family Residential (R-1B)	9,345	Vacant	HILLENDALE II
54	3621	122 4721 2 39	4338 17 AVENUE	Single Family Residential (R-1B)	7,554	Vacant	HILLENDALE II
55	3622	122 4721 4 81	4339 17 AVENUE	Single Family Residential (R-1B)	9,359	Vacant	HILLENDALE II
56	3623	122 4721 2 38	4342 17 AVENUE	Single Family Residential (R-1B)	10,718	Vacant	HILLENDALE II
57	3624	122 4721 4 82	1607 44 STREET	Single Family Residential (R-1B)	13,505	Vacant	HILLENDALE II
58	3625	122 4721 4 87	1501 43B STREET	Single Family Residential (R-1B)	9,215	Vacant	HILLENDALE II
59	3626	122 4721 4 83	1504 43B STREET	Single Family Residential (R-1B)	9,764	Vacant	HILLENDALE II
60	3627	122 4721 4 86	1505 43B STREET	Single Family Residential (R-1B)	9,244	Vacant	HILLENDALE II

Sr. No.	Roll #	Legal (Plan, Block, Lot)	Address	Zoning	Area (Square Feet)	Current Use	Neighbourhood
61	3628	122 4721 4 84	1508 43B STREET	Single Family Residential (R-1B)	9,675	Vacant	HILLENDALE II
62	3629	122 4721 4 85	1509 43B STREET	Single Family Residential (R-1B)	10,610	Vacant	HILLENDALE II
63	3630	122 4721 4 94	4316 15 AVENUE	Single Family Residential (R-1B)	12,399	Vacant	HILLENDALE II
64	3631	122 4721 4 93	1507 43A STREET	Single Family Residential (R-1B)	9,135	Vacant	HILLENDALE II
65	3632	122 4721 4 90	1510 43A STREET	Single Family Residential (R-1B)	12,146	Vacant	HILLENDALE II
66	3633	122 4721 4 92	1511 43A STREET	Single Family Residential (R-1B)	8,836	Vacant	HILLENDALE II
67	3634	122 4721 4 89	1514 43A STREET	Single Family Residential (R-1B)	7,840	Vacant	HILLENDALE II
68	3635	122 4721 4 91	1515 43A STREET	Single Family Residential (R-1B)	8,839	Vacant	HILLENDALE II
69	3636	122 4721 4 62	1504 43 STREET	Single Family Residential (R-1B)	10,469	Vacant	HILLENDALE II
70	3637	122 4721 3 60	1507 43 STREET	Single Family Residential (R-1B)	9,239	Vacant	HILLENDALE II
71	3638	122 4721 4 63	1508 43 STREET	Single Family Residential (R-1B)	7,802	Vacant	HILLENDALE II
72	3639	122 4721 3 59	1511 43 STREET	Single Family Residential (R-1B)	8,868	Vacant	HILLENDALE II

Sr. No.	Roll #	Legal (Plan, Block, Lot)	Address	Zoning	Area (Square Feet)	Current Use	Neighbourhood
73	3640	122 4721 4 64	1512 43 STREET	Single Family Residential (R-1B)	7,848	Vacant	HILLENDALE II
74	3641	122 4721 3 58	1515 43 STREET	Single Family Residential (R-1B)	8,799	Vacant	HILLENDALE II
75	3643	122 4721 3 57	1519 43 STREET	Single Family Residential (R-1B)	9,807	Vacant	HILLENDALE II
76	3644	122 4721 4 66	1520 43 STREET	Single Family Residential (R-1B)	7,940	Vacant	HILLENDALE II
77	3645	122 4721 3 56	1523 43 STREET	Single Family Residential (R-1B)	9,024	Vacant	HILLENDALE II
78	3646	122 4721 4 67	1524 43 STREET	Single Family Residential (R-1B)	7,986	Vacant	HILLENDALE II
79	3648	122 4721 2 55	1601 43 STREET	Single Family Residential (R-1B)	7,702	Vacant	HILLENDALE II
80	3649	122 4721 4 69	1602 43 STREET	Single Family Residential (R-1B)	8,092	Vacant	HILLENDALE II
81	3650	122 4721 2 54	1605 43 STREET	Single Family Residential (R-1B)	7,534	Vacant	HILLENDALE II
82	3651	122 4721 4 70	1606 43 STREET	Single Family Residential (R-1B)	8,139	Vacant	HILLENDALE II
83	3652	122 4721 2 53	1609 43 STREET	Single Family Residential (R-1B)	7,534	Vacant	HILLENDALE II
84	3653	122 4721 4 71	1610 43 STREET	Single Family Residential (R-1B)	8,185	Vacant	HILLENDALE II

Sr. No.	Roll #	Legal (Plan, Block, Lot)	Address	Zoning	Area (Square Feet)	Current Use	Neighbourhood
85	3654	122 4721 2 52	1613 43 STREET	Single Family Residential (R-1B)	7,534	Vacant	HILLENDALE II
86	3655	122 4721 4 72	1614 43 STREET	Single Family Residential (R-1B)	12,560	Vacant	HILLENDALE II
87	3656	122 4721 2 51	1617 43 STREET	Single Family Residential (R-1B)	8,342	Vacant	HILLENDALE II
88	3657	122 4721 2 50	1621 43 STREET	Single Family Residential (R-1B)	9,801	Vacant	HILLENDALE II
89	3658	122 4721 2 49	1625 43 STREET	Single Family Residential (R-1B)	11,423	Vacant	HILLENDALE II

